# River Cruise Tourism

Inland Waterway Authority of India

10<sup>th</sup> February 2025

1 IWAI: Overview River Cruise Operation on NWs Status of River Cruises in India

Recent development/
Initiatives and routes
identified for River Cruises

Way Forward





# As per section 14 of IWAI Act, 1985, IWAI is mandated with the development and regulation of waterways which are declared as National Waterways in India



Establishment of Inland Waterways Authority of India & Declaration of NW-1 (Ganga-Bhagirathi-Hooghly river system)



Declaration of Brahmaputra river as NW-2



Declaration of West
Coast Canal
(Kottapuram- Kollam),
Champakkara &
Udyogamandal canals
as NW-3.



Declaration of NW-4

(River Krishna,

Godavari and

Buckingham Canal

system) and NW-5

(East Coast Canal and

Mahanadi Delta Rivers)



Declaration of 106
new National
Waterways under
The National
Waterways Act, 2016

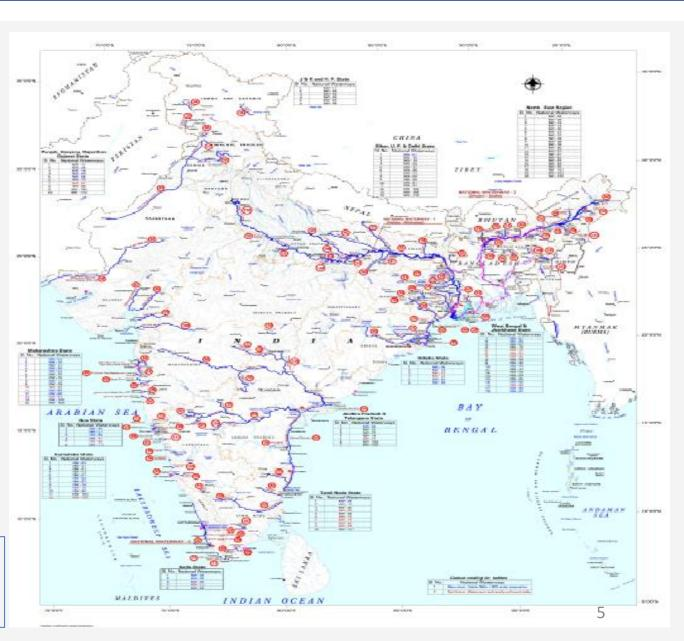
Total No. of NWs - 111

# **Details of National Waterways**



Total No. of National Waterways	111
Total Length of National Waterways	20,187 km
No. of Operational National Waterways	<u>26</u>
Length of operational National Waterways	4894 km

- ❖ 111 NWs spread across 23 States and 4 UTs.
- ❖ No NWs in 5 States and 4 UTs.



# Inland Waterways Authority of India (IWAI) — Key Functions



# **Infrastructure Development**

- Maintenance & Development of fairways;
- Terminals & allied infrastructure;
- Navigational Aids



## **Technical studies**

- Feasibility & Navigational/ Cargo movement Studies
- Detailed Project Report (DPR) for potential projects



### **Advise & Assistance**

- Assistance to States/Central govt. in IWT sector development
- Nodal agency for Inland Waterway Development Council



### **Promotion of IWT**

- Advocacy, public outreach and communications
- Stakeholder's engagements
- Livelihood support/
   Community jetties



# **Training & Development**

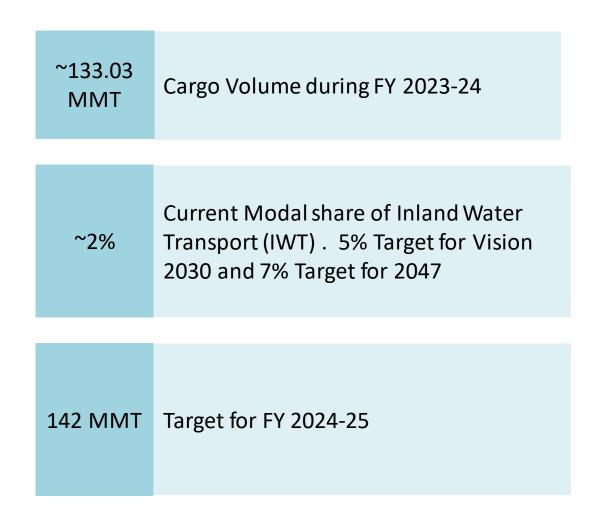
Training centers by IWAI at:

- National Inland Navigation Institute (NINI) at Patna
- Maritime Skill Development Centre at Guwahati

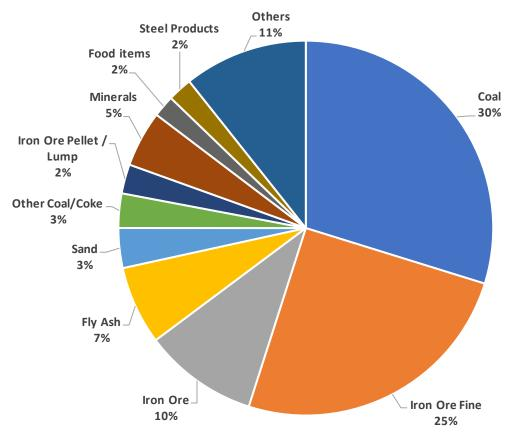
#### **IBP Route**

 Facilitation of Cargo/Passenger movement on IBP route

# Cargo Movement on IWT



### **Commodity Profile FY 2023-24**



# Tourist Movement through River Cruise on IWT

National Waterway	2018-19	2019-20	2020-21	2021-22	2022-23	2023-24	2024-25 (Dec)
NW-1 (11 vessels)							
Total trip performed/ No. of Tourists	48/1588	94/2177	03/109	02/64	96/8632	218/9481	46/1956
PIWT&T Routes (04 vessels)							
Total trips performed/ No. of Tourists	03/45	04/73	01 /56	01/36	3/46	21/656	2/30
NW-2 (8 vessels)							
Total trip performed/ No. of Tourists	44/645	51/688	-	04/49	72/700	116/1103	41/525
NW-3 (1 vessel)							
Total trip performed/ No. of Tourists	1/6	16/148	1/2	-	14/228	16/191	8/73
TOTAL	96/2284	165/3086	5/167	7/149	185/9606	371/11,431	32/774



# RIVER CRUISE OPERATIONS ON NWS (OPERATIONAL STRETCHES)

NW-1 (Ganga River)	Kolkata-Varanasi stretch (UP, Bihar, Jharkhand & West Bengal)
NW-2 (Brahmaputra River)	Dhubri-Dibrugarh stretch (Assam)
NW-3 (West Coast Canal)	Kottappuram–Kollam stretch (Kerala)
NW-27 & NW-68 (Cumberjua & Mandovi Rivers)	<ul> <li>Tourism Jetty Patto – Chorao Island – Old Goa – Divar Island – Tolto Ferry Ghat – Cortalim (Goa)</li> </ul>
NW-97 (Sunderbans Waterways)	Namkhana - Bhagabatpur - Sajnekhali – Hemnagar (West Bengal)
Indo-Bangladesh Protocol Route	Kolkata-Bali Island
NW-5 (Matai River & East Coast Canal)	Bhitirkanika-Hukitola-Paradip (Odisha and West Bengal)
NW-8 (Alappuzha- Changanassery Canal)	Alapuzha and Changanassery (Kerala)

# River Cruise Operations on NWs (Operational Stretches)

NW-9 (Alappuzha- Kottayam– Athirampuzha Canal)	Alapuzha and Kottayam (Kodimatha – Pallom) (Kerala)
NW-1 (Ganga River)	Engineering College - Digha Bridge, Patna (Bihar)
NW-14	
(Baitarni River)	Aradi - Nalitpatia – Khola (Odisha)
NW-47	
(Jalangi River)	Mayapur - Kadamtala Ghat (West Bengal)
NW-73	
(Narmada River)	Statue of Unity (Maharashtra & Gujarat)
NW-87	
(Sabarmati River)	Gandhi Bridge – Nehru Bridge, Ahmedabad (Gujarat)
Outside NW	Barkul - Kalijai - Nalaban - Nairi – Satapada on Chilika Lake

# STATUS OF RIVER CRUISE CIRCUITS IN VARIOUS NATIONAL WATERWAYS

# SUMMARY OF RIVER CRUISE CIRCUITS IDENTIFIED IN VARIOUS NATIONAL WATERWAYS

\* Total No. of Cruise Circuits : 38

• Luxury : <u>07</u>

Budget : <u>13</u>

Local : 18

♦ OPERATIONAL : 15

**❖ DEVELOPMENT IN PROGRESS** : <u>13</u>

**❖ ACTION TO BE TAKEN UP FOR DEVELOPMENT** : **○8** 

❖ TO BE RE-ASSESSED : 02

State	National Waterway	Operational Route	<b>Development in progress</b>	Action to be taken
	NW-4		Srisailam – Akkamahadevi	
Andhra Pradesh (2	NW-4		Caves Polavaram-Pochavaram	
circuits)	NW-4		Nagarjuna Sagar Dam	
	NW-2	Dhubri - Dibrugarh	ragarjana Sagar Barn	
Assam (2 circuits)	NW-16			Lakhipur - Badarpur - Karimganj
		Kolkata - Varanasi (passing through Bihar)		
Bihar (2 circuits)	NW-1			
Dallei (4 aireait)	NW 110	Engineering College- Digha Bridge)		Conic Vibor Logothur
Delhi (1 circuit)	NW-110			Sonia Vihar-Jagatpur  Mariim Calvala Pharael Bridge
	NW-25			Morjim - Colvale Dhargal Bridge  Britana Jothy Aldana Jothy
	NW-71			Britona Jetty - Aldona Jetty  Cartalina - Bassaira - Baia
Goa (4 circuits)	NW-111			<u>Cortalim – Rassaim – Raia – Sanvordem</u>
· · · · · ·	NW-27 and NW- 68	Tourist Jetty Patto- Chorao Island- Old Goa- Divar Island- Tolto Ferry Ghat- Cortalim		
	NW-73	Statue of Unity	<u>Upstream SSD - Barwani</u>	
Gujarat (3 circuits)	NW-87	Gandhi Bridge, Ahmedabad - Nehru Bridge, Ahmedabad		
	NW-100		<u>Dumas - Old Surat Castle</u>	14

State	National Waterway	Operational Route	Development in progress	Action to be taken
Himachal Pradesh (1 circuit)	NW-84			Near Atal Setu - Ranjit Sagar Dam
Jammu and	NW-49		Zero bridge - Chattabal	
Kashmir (2 circuits)	NW-84			Near Atal Setu - Ranjit Sagar Dam
Jharkhand(1 circuit)	NW-1	Kolkata - Varanasi (passing through Jharkhand)		
	NW-43 and NW- 74			Ashok Nagar - Thumbe Village
Karnataka (4	NW 51		Beechanahalli - Beeramballi	
circuits)	NW 52		Karwar Port - Virje near Kadra Dam	
	NW-90		Honnavar Port - Gersoppa	
14 1 40	NW-3	Kottappuram - Kollam		
Kerala (3 circuits)	NW-8	Alappuzha - Changanessary		
Gircuits)	NW-9	Alappuzha - Kodimatha		

State	National Waterway	Operational Route	Development in progress	Action to be taken
	NW-53		Gaimukh - Panju Island	
Maharashtra (3 circuits)	NW-83		Murud - Janjira - Padmagurg	
(3 circuits)	NW-89			<u>Harihareshwar</u>
Odisha (3	NW-5	Bhitarkarnika - Hukitola - Paradeep		
circuits)	NW-14	<u> Aradi - Nalitpatia - Khola</u>		
	Outside NW	Chilka Lake		
Punjab (1 circuit)	NW-84			Near Atal Setu - Ranjit Sagar Dam
Rajasthan (1 circuit)	Outside NW			Kota Barrage- Jawahar Sagar Dam
	NW-1	Kolkata-Varanasi		
Uttar	NW-40	-	Naya Ghat - Guptar Ghat	
Pradesh (4	NW-42	-		Pucca Bridge - Gomti Barrage
circuits)	NW-110	<u>-</u>	Vishram Ghat, Mathura - Keshi Ghat, Mathura	

State	National Waterway	Operational Route	Development in progress	Action to be taken
	NW-1	Kolkata - Varanasi	-	
	NW-47	Mayapur - Kadamtala Ghat	-	
West Bengal	NW-60	-		Mukutmanipur- Banpukuria
(4 circuits)	NW-97	Namkhana-Bhagabatpur- Sajnekhali-Hemnagar		
	IBP	Kolkata – Bali Island		
International (1 circuit)	IBP	Kolkata-Dhaka		

# STATUS / ACTION TAKEN BY IWAI FOR RIVER CRUISE CIRCUITS

# OPERATIONAL RIVER CRUISE CIRCUITS 15 CIRCUITS

- Cruise Circuit: KOLKATA VARANASI ON NW-1 (Ganga-Bhagirathi-Hooghly River System) OPERATIONAL
- Category: Luxury River Cruise
- States Covered: West Bengal, Jharkhand, Bihar, UP

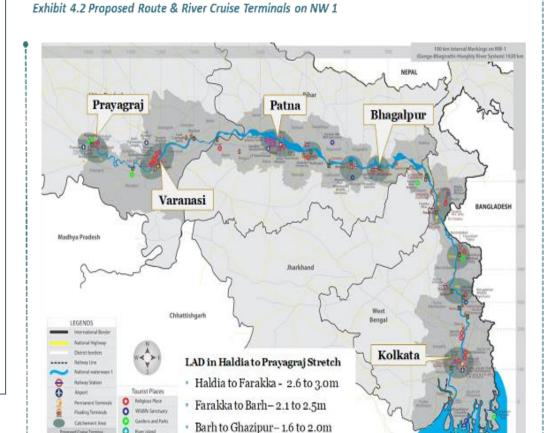
CRUISE WITH NIC	DAY CRUISING	
Operational Circuits	Proposed Circuits	<b>Operational Circuits</b>
<ul><li>i. Kolkata-Patna (815 Km)</li><li>ii. Kolkata-Varanasi (1168 Km)</li><li>iii. Kolkata-Murshidabad (301 Km)</li><li>iv. Kolkata-Sundarbans (306 Km)</li></ul>	Varanasi – Chunar (28 Km) Varanasi – Ghazipur (134 Km)	Varanasi Patna Kolkata

## List of Cruise operators:

- 1. M/s Assam Bengal Navigation Co. Pvt. Ltd,
- 2. M/s Heritage River Journeys Pvt. Ltd,
- 3. M/s. Vivada Corporation
- 4. M/s Pandaw Cruise Pvt Ltd.

#### Status/Intervention by IWAI:

- > Community Jetties available at Sultanganj, Munger, Barh, Buxar and Ghazipur
- > Floating Jetty is available at Bhagalpur and Varanasi, Upstream Farakka, Hazardwari, Matiari, Shantipur, Kalna, Bandel, IM Jetty, Botanical Garden
- > High Level, Low-Level Jetty and floating jetty available at Patna
- > Bunkering & Shore electric facility available at Varanasi, Patna, U/s Farakka, Hazardwari, Shantipur, Bandel, IM Jetty, GR Jetty and Botanical Garden.
- > Day navigational aids in the entire stretch
- > Night navigational aids from Kolkata to Ghazipur in the entire stretch
- Tug assistance in case of vessel in distress
- Pilotage



Ghazipur to Prayagraj-1.1 to 1.5m

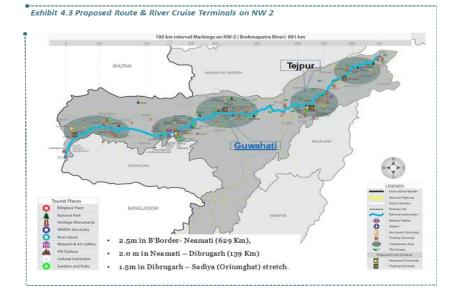


- Cruise Circuit: DHUBRI DIBRUGARH ON NW-2 (Brahmaputra River) - OPERATIONAL
- ❖ Category: Luxury River Cruise
- States Covered: Assam

CRUISE WITH NIGHT STA	DAY CRUISING	
Operational Circuits	Proposed Circuits	Operational Circuits
<ul> <li>i. Guwahati-Silghat/Tezpur (185km)</li> <li>ii. Guwahati-Neamati/Kamlabari (374km)</li> <li>iii. Guwahati-Dibrugarh (513km)</li> <li>iv. Guwahati-Goalpara-Dhubri (223km)</li> </ul>	Guwahati- Pobitora	Guwahati, Dibrugarh, Tezpur & Guijan

#### Status / Present intervention so far:

- Floating Jetties at Dhubri, Jogighopa, Pandu, Tezpur, Silghat, Biswanath Ghat, Neamati and Dibrugarh.
- Fixed Terminal available at Dhubri, Pandu, Bogibeel (Dibrugarh)
- Bunkering is available at all the floating Jetties.
- Shore electric facility available at Dhubri, Pandu and Bogibeel (Dibrugarh).
- > Day navigational aids in the entire stretch
- Night navigational aids from Dhubri to Silghat. Plan to extend up to Bogibill.
- > Tug assistance in case of vessel in distress
- Pilotage



# **❖** List of Cruise with night stay:

MV Sukapha : Guwahati-Neamati / Bogibeel

MV Charaidew II : Guwahati-Neamati / Bogibeel

MV Mahabahu : Dhubri / Guwahati-Neamati / Bogibee

• RV Kindat Pandaw : Guwahati-Neamati / Bogibeel

• MV Rudra Singha : Guwahati-Neamati / Bogibeel

MV Rudra Singha II : Guwahati-Neamati / Bogibeel

MV Ganga Vilas : Varanasi-Dibrugarh

#### ❖ List of Local Cruise:

MV Manashputra (Alfresco Grand)

: Guwahati

MV Jolporee

: Guwahati

MV Kohua Bon

: Guwahati

MV Mukuta

: Dibrugarh

MV Kanchanjangha

: Dibrugarh

• SB OM - Guijan

SB Royal Prince - Guijan



❖ Cruise Circuit: Kottappuram – Kollam (168 Km) on NW-3 (West Coast Canal) - OPERATIONAL

Category: Luxury River Cruise

States Covered: Kerala

CRUISE WITH NIGHT	DAY CRUISING	
Operational Circuits	Operational Circuits	
i. Kochi-Alapuzha (62.5 Km) ii. Alapuzha-Kollam(85.5 Km)	-	Alapuzha and Changanassery

Cruise Operators: M/s Adventure Resorts and Cruises Pvt. Ltd.

M/s. KSINC Limited

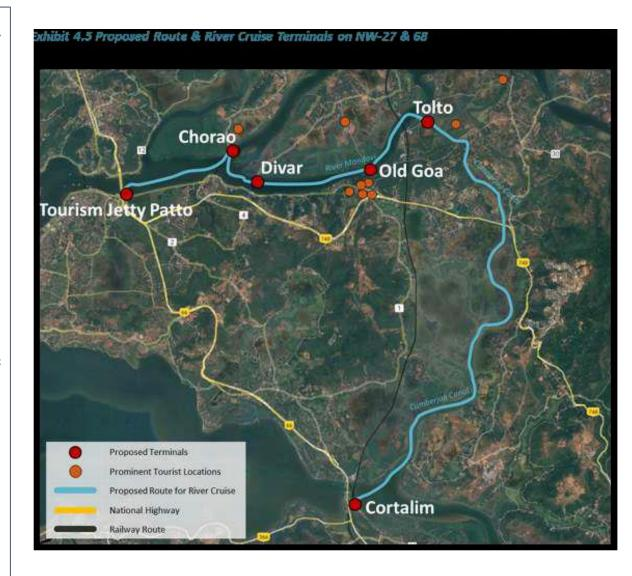
### Status / Intervention by IWAI:

- Fixed terminal at Kottapuram, Aluva, Maradu, Vaikkom, Thannermukkom, Alappuzha, Thrikunnapuzha, Kayamkulam and Kollam terminal
- 3 Floating pontoons are being provide at Vaikkom, Thannermukkom, and Kayamkulam
- 312 Solar lighted FRP buoys & 17 Beacon lamp posts are maintained & operational to facilitate round the clock safe navigation in the entire stretch.
- Regular Thalweg survey are being carried out on monthly basis in all the stretches.
- RO-RO vessels M.V. CV RAMAN & M.V. ADI SHANKARA are operational at Bolgatty & Willington Island Terminals.
- Bank protection work in critical areas in Champakkara canal & WCC are being carried out.
- Bunkering is available at all the terminals.

Exhibit 4.4 Mapping of identified routes on NW-3



- Cruise Circuit: Tourism jetty Patto Chorao Island Old Goa Divar Island Tolto ferry ghat Cortalim on NW-27 (Cumberjua River) and NW-68 (Mandovi River) OPERATIONAL
- Category: Luxury Cruise
- States Covered: Goa
- **❖** Status:
- The circuit is already active between Old Goa and Captain of Ports jetty at Panjim. There is no further movement of existing cruises. 2 jetties have been provided in this reach.
- Ten additional floating jetties on NW-27-(Cumberjua canal),
   68 & 111- (Zuari River), awarded Completion by June
   2025.
- Dredging is planned on NW-27 and NW- 68.

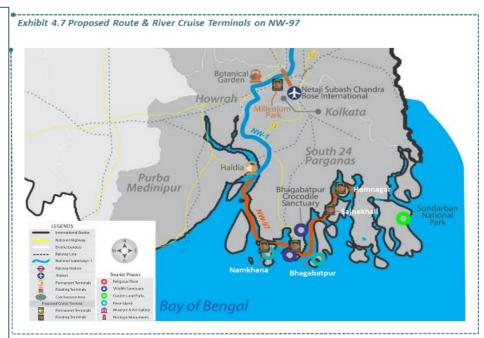


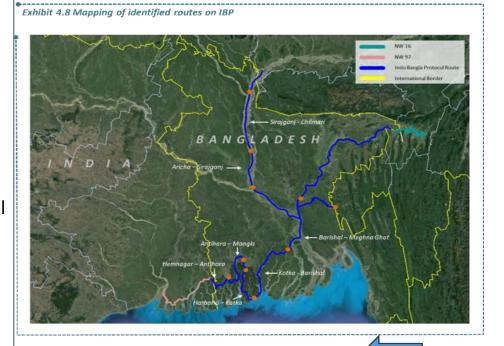
- Cruise Circuit: Namkhana Bhagabatpur Sajnekhali Hemnagar on NW-97 (Sundarbans) and IBP Route- OPERATIONAL
- Category: Luxury River Cruise
- States Covered: West Bengal

CRUISE WITH NIGHT STAY	DAY CRUISING	
Operational Circuits	Proposed Circuits	Operational Circuits
<ul> <li>i. Kolkata-Sundarbans (306 KM)</li> <li>ii. Kolkata-Dhaka (896 KM)</li> <li>iii. Kolkata-Pandu via Dhaka (1439 Km)</li> <li>iv. Kolkata – Bali Island (235 Km)</li> </ul>		Kolkata and Sundarbans

#### ❖ Status:

- Floating Jetty at Namkhana
- Landing facility at Bali Island (Jetty under construction)
- RCC Finger Jetty at Bhagabatpur and Sajnekhali
- ➤ IWAI jetty planned at Hemnagar Work order issued for construction of steel pontoon jetty.
- Land for shore facilities to be acquired for all the above locations.
- > Day and night navigational facilities
- Pilotage





- ❖ Cruise Circuit: Bhitirkanika-Hukitola-Paradip on NW-5 (East Coast Canal) OPERATIONAL
- ❖ States Covered: Odisha
- ❖ Category: Budget River Cruise

## Status:

#### > Bhitarkanika:

8 jetties HDPE pontoon jetties are available inside the core reserve forest. (Khola, Dangamal, Bagagahan, Suajore, Kalibhanjatia, Gupti, Ekakula, HabaiKhati)

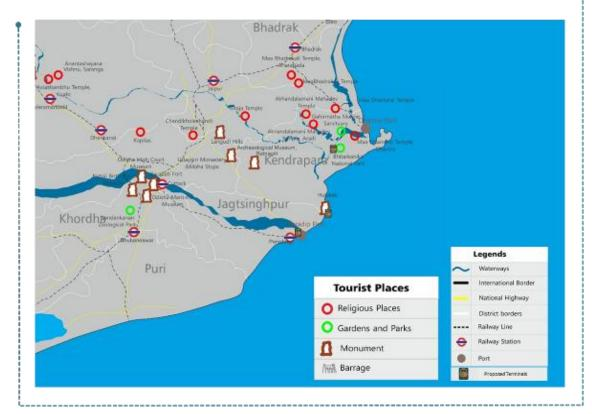
#### > Hukitola Island:

HDPE pontoon jetty is available for embarking and disembarking of passengers.

- > Paradip Beach/Port:
- o RCC Jetty of Fishing Harbor is available
- Paradip Port with all modern amenities for handling of cargo.
- Gupti ghat:
- 1 floating terminal is provided.







- Riverine Distance NW-5 (River Brahmani)
- Bhitarkanika(Talchua) Hukitola 65 km
- Hukitola Paradip beach 26 km
- Paradip Beach- Paradip Port 07 km
   Total 98 km

- Cruise Circuit: Alapuzha and Changanassery (29.12 Km) on NW-8 (Alappuzha- Changanassery Canal) OPERATIONAL
- ❖ Category: Budget River Cruise
- ❖ States Covered: Kerala

# Status / Intervention by IWAI :

- Permanent terminal at Alappuzha
- ➤ 15 Solar Lights FRP Buoys are maintained and operational to facilitate round the clock safe navigation in the entire stretch
- Additional new 15 Nos of Beacon lamps post are being installed in the NW–8 at various locations for smooth movement of IWT Vessels during night time.
- Regular Thalweg survey are being carried out on monthly basis in all the stretches.
- ➤ Bank protection work in critical areas in Alappuzha Changanassery (Vellinayanadu) are being carried out.
- > Currently Passenger and Tourist boats are operating in NW-8.



- Cruise Circuit: Alapuzha and Kottayam (Kodimatha Pallom- 38 Km) on NW-9 (Alappuzha- Kottayam Athirampuzha Canal)- OPERATIONAL
- ❖ Category: Budget River Cruise
- States Covered: Kerala
- Status / Intervention by IWAI :
  - > Permanent terminal at Alappuzha
  - One floating terminal proposed at Alappuzha
  - ➤ 25 Solar Lights FRP Buoys are maintained and operational to facilitate round the clock safe navigation in the entire stretch
  - ➤ Additional new 15 Nos of Beacon lamps post are being installed in the NW-9 at various locations for smooth movement of IWT Vessels during night time.
  - Regular Thalweg survey are being carried out on monthly basis in all the stretches.
  - ➢ Bank protection work in critical areas in Alappuzha Kottayam (Kodimatha Pallom) are being carried out.
  - > Currently Passenger and Tourist boats are operating in NW-9.



Cruise Circuit: Engineering College - Digha Bridge (9 KM), Patna on NW-1 (River Ganga)- OPERATIONAL

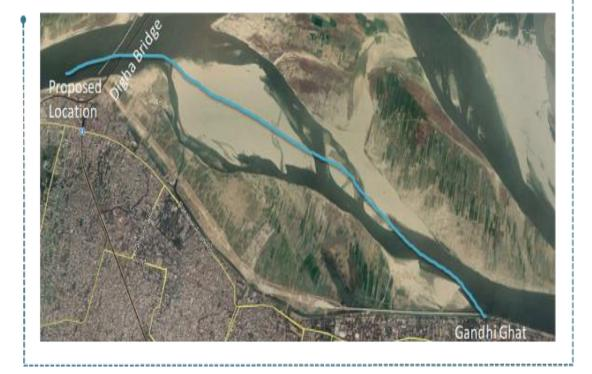
Category: Local Ferry Cruise

❖ States Covered: Bihar

## ❖ Status:

- NIT Ghat : Berthing facility is provided by BSTDC, Govt. of Bihar
- Digha: Floating Jetty is provided.
- ➤ 1 RO Pax vessel (M.V. Paramhans) is available and being operated by Bihar tourism
- Dredging/Bandalling in progress
- Day/Night Navigation aids available

Exhibit 4.22 Mapping of identified routes in Patna in NW 1





Cruise Circuit: Aradi - Nalitpatia - Khola on NW-14 (River Baitarani):
OPERATIONAL

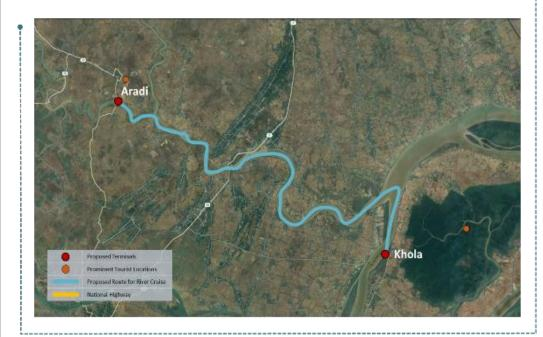
Category: Local Ferry Cruise

States Covered: Odisha

#### ❖ Status:

- ➤ One RCC jetty at Nalpatia (chainage 27 km) is available for accommodating country boat.
- ➤ The distance from Akhandalamani (Mahadev) Shiva Temple, Aradi to jetty is approximately 2 km.
- Passenger boats in the region are operated both by the Odisha Tourism Development Corporation (OTDC) and private boat operators.
- Riverine Distance NW-14 (River Baitarani)
  - o Aradi Nalitpatia 27.00 km
  - o Aradi Khola 30.50 km
  - Nalitpatia- Khola 5.50 km

Exhibit 4.25 Proposed Route & River Cruise Terminals on NW-14

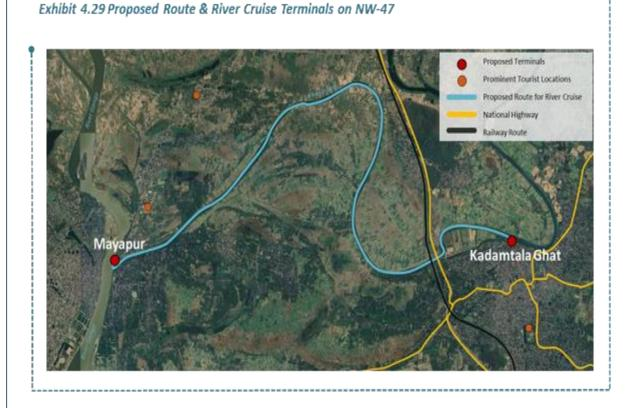




<sup>\*</sup> Nalitpatia is a confluence point of NW-14 with NW-5 at chainage 24 km

**Cruise Circuit:** Mayapur - Kadamtala Ghat (19.5 km) on NW-47 (Jalangi River) **–OPERATIONAL** 

- Category: Local Ferry Cruise
- States Covered: West Bengal
- Status/ Interventions by IWAI:
- Two community jetties proposed at this location Land to be acquired for shore facilities.



❖ Cruise Circuit: Statue of Unity on NW-73 (Narmada River)- OPERATIONAL

❖ Category: Local Ferry Cruise

**States Covered:** Gujarat

❖ Status:

➤ This circuit is operational with a fixed jetty constructed by Gujarat Maritime Board.



Cruise Circuit: Gandhi Bridge – Nehru Bridge, Ahmedabad on NW-87 (Sabarmati River):
OPERATIONAL


❖ Category: Local Ferry Cruise

**States Covered:** Gujarat

**❖** Status:

The cruise is being run by Ahmedabad Municipal Corporation.

Exhibit 4.36 Proposed Route & River Cruise Terminals on NW-87



- Cruise Circuit: Barkul Kalijai Nalaban Nairi Satapada on Chilika Lake (Outside National Waterways): OPERATIONAL
- Category: Local Ferry Cruise
- States Covered: Odisha

#### ❖ Status:

- ➤ Ports & IWT, Govt. of Odisha has developed two jetties one at Satapada & one at Balugaon for access of passengers & tourists.
- The Govt. motor launch facilities is available at Balugaon for transporation of passengers from Balugaon (Khurda) to Krushnaprasad Garh (Puri) every day.
- More than thousands of private mechanized country made boats (Bhut-bhuties) are available around the lake mainly at Satapada recreational harbour & Balugaon govt jetties for movement of tourist to Kalijai temple, Nalabana sanctuary, Dolphin & bird sightseeing.
- Apart from this many Govt organisations like CDA (Chilika Development Authority), OTDC (Odisha tourism Development Corporation), other private operators operate boating & luxury cruise services around the lake for tourists.
- CDA (Chilika Development Authority) operates RO-RO services from Satapada(Puri) to Jhanikuda(Ganjam) for transporation of passengers & goods daily.
- Currently, Ports & IWT, Govt of Odisha is developing two RO-PAX jetties i.e at Balugaon (Khurda) & Krushnaprasad Garh (Puri) under Sagarmala Project for safe movement of passengers & vehicles.
- > Distance of prominent locations in Chilika lake from Barkul:
  - Barkul- Kalijal temple 4 km
  - Barkul Nalabana 11.30 km
  - Barkul Nairi 20 km
  - Barkul Satapada 31.50 km

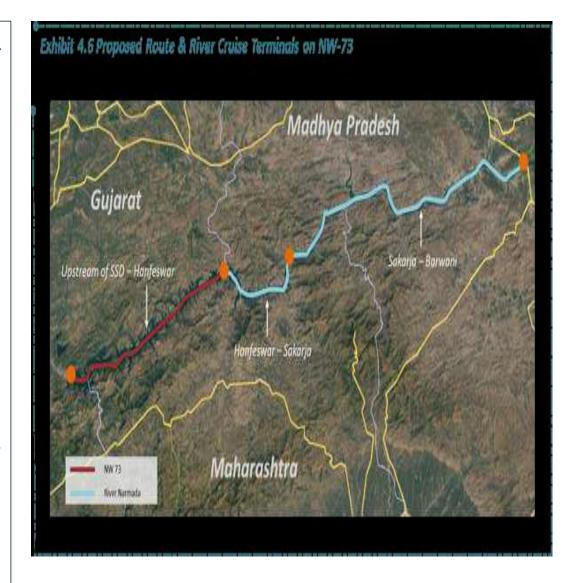
Exhibit 4.39 Mapping of identified routes on Chilika Lake





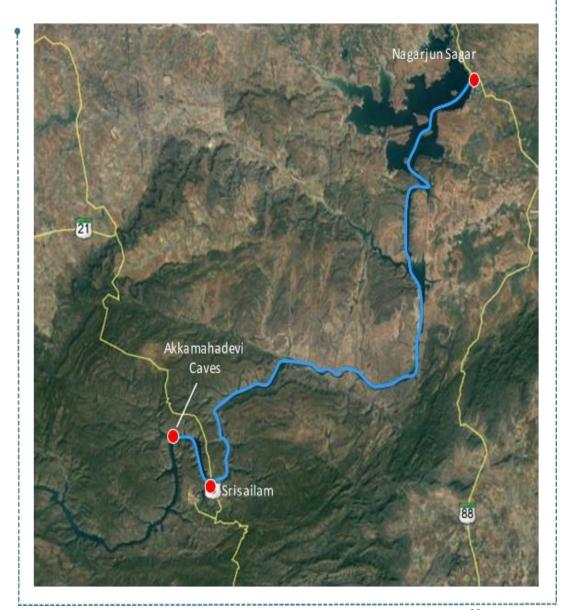
# DEVELOPMENT IN PROGRESS 13 CIRCUITS

- Cruise Circuit: Upstream Sardar Sarovar Dam- Barwani on NW 73 (River Narmada)- DEVELOPMENT IN PROGRESS
- Category: Luxury River Cruise
- States covered: Gujarat and Madhya Pradesh
- ❖ Status:
  - 2 jetties for cruise tourism on river Narmada (NW-73, Gujarat) to be completed by Mar 25.
  - > 2 jetties provided in MP on Narmada River.
  - ➤ Tripartite MoU signed between IWAI, MP and Gujarat for promoting river cruise tourism from Statute of Oneness (MP) to Statue of Unity (Gujarat).
  - Project is underway.

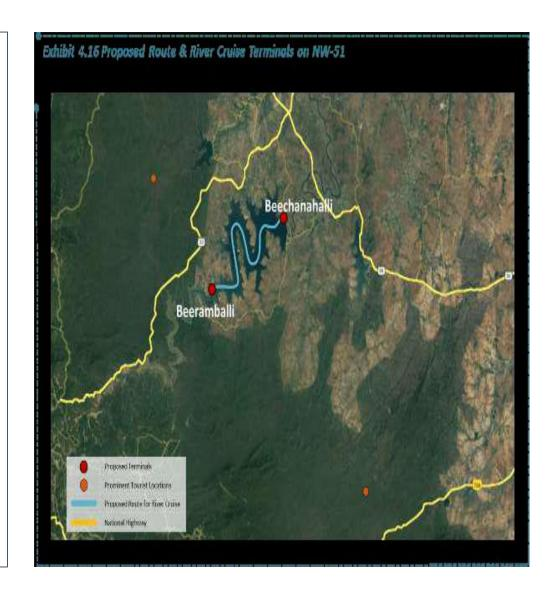


- Cruise Circuit: Srisailam Nagarjuna Sagar Dam on NW-4 (Krishna-Godavari) - DEVELOPMENT IN PROGRESS
- ❖ Category: Budget River Cruise
- States Covered: Andhra Pradesh, Telangana
- ❖ Length of active stretch in Kilometres: 16 km
- Intervention by IWAI so far :
- > IWAI conducted a Joint Site Inspection along with the officials of Telangana Tourism Development Corporation, Govt. of Telangana
- ➤ Tenders invited for "Design, construction, supply installation, testing and commissioning floating Steel Pontoons (03 nos) and steel Gangways (03 nos) for providing Floating Terminal facilities in the river Krishna, Telangana in NW-4".
- Proposed locations of 3 nos Pontoons:
  - Nagarjuna Sagar Dam (NW-4),
  - Nagarjuna Konda (Island) (NW-4),
  - U/s of Srisailam Dam (NW-4) -
- Tender Closing date: 22.02.2025.

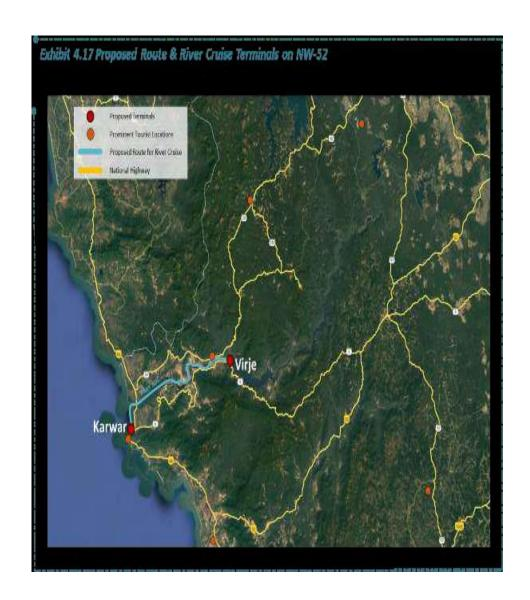
Exhibit 4.9 Nagarjuna Sagar-Srisailam-Akkamahadevi Caves Proposed Route



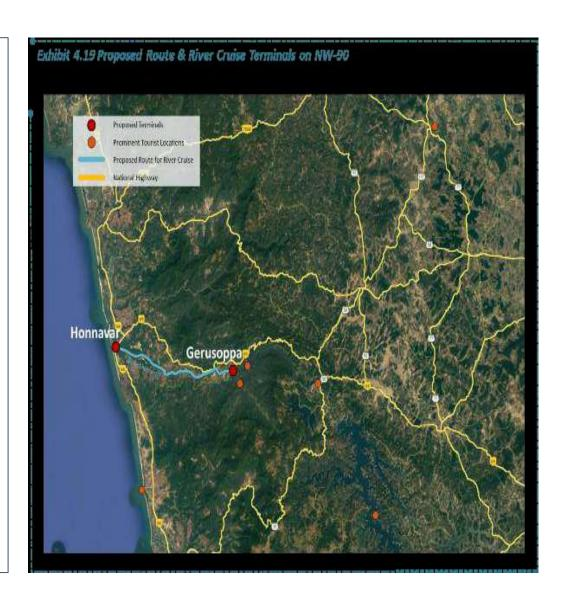
- ❖ Cruise Circuit: Beechanahalli Beeramballi on NW-51 (Kabini River): DEVELOPMENT IN PROGRESS
- ❖ Category: Budget River Cruise
- States Covered: Karnataka
- ➤ 1 jetty at Beeramballi is being provided.
- ➤ River Kabini (NW-51) Jetties for cruise tourism with navigational aids/ transit lights.



- ❖ Cruise Circuit: Karwar Port Virje near Kadra Dam on NW-52 (Kali River)- DEVELOPMENT IN PROGRESS
- ❖ Category: Budget River Cruise
- **States Covered:** Karnataka
- > Jetty( 24 m x 6m ) at Sadashivgad already installed and is proposed to be augmented to 30 m x 6 m.
- ➤ Navigational aids in river Kali (NW-52) will be provided.
- ➤ The navigation till Kadra Dam is not happening as of now. It is concentrated from sadashivgad to Sea.



- ❖ Cruise Circuit: Honnavar Port Gersopa on NW-90 (Sharavati river): DEVELOPMENT IN PROGRESS
- ❖ Category: Budget River Cruise
- ❖ States Covered: Karnataka
- > Jetty being provided at both the places.
- Navigational Aids will also be provided.



❖ Cruise Circuit: Dumas – Old Surat Castle on NW 100 (Tapi river)- DEVELOPMENT IN PROGRESS

❖ Category: Budget River Cruise

**❖ States Covered:** Gujarat

**❖** Status:

2 jetties being provided.

Dredging also being carried out in Dumas Channel.



- Cruise Circuit: Pollavaram-Pochavaram on NW-4: Development In Progress
- Category: Local Ferry Cruise
- ❖ Length of active stretch in Kilometres: 45 km
- Intervention by IWAI so far :
- Joint Site Inspection along with the officials of Andhra Pradesh Tourism Development Corporation, Govt. of Andhra Pradesh conducted.
- Tenders invited for floating Steel Pontoons (06 nos) and steel Gangways (06 nos) for providing Floating Terminal facilities in the river Godavari, Andra Pradesh in NW-4" with closing date 22.02.2025.

#### **Proposed locations of 6 nos Pontoons:**

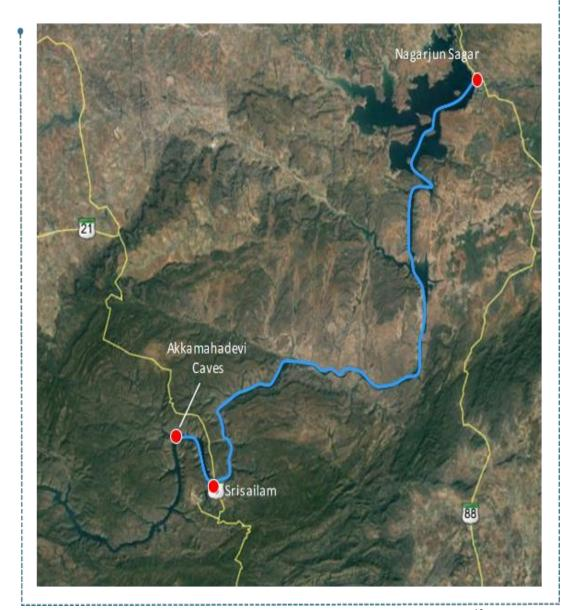
- 1. Gandipochamma temple (NW-4) 02 nos Steel
- 2. Pochavaram (NW-4) 02 nos Steel
- Perantapalli Village (NW-4) 02 nos Steel
- ❖ List of local cruise / ferry operators engaged in river tourism:
- Andhra Pradesh Tourism Development Corporation, Govt. of Andhra Pradesh.
- M/s. Sri Veeraswara Papikondalu Boat Owners Welfare Association, Private operators.
- M/s. Bhadradri Papikondalu Boat Association, Private operators.

Exhibit 4.23 Proposed Route & River Cruise Terminals on NW-4 (Polavaram – Pochavaram)



- Cruise Circuit: Srisailum Akkamahadevi Caves on NW-4 (Krishna-Godavari) Development In Progress
- Category: Local Ferry Cruise
- States Covered: Andhra Pradesh, Telangana
- Length of active stretch in Kilometres: 10 km
- Intervention by IWAI so far :
- > IWAI conducted a Joint Site Inspection along with the officials of Telangana Tourism Development Corporation, Govt. of Telangana
- ➤ Tenders invited for floating Steel Pontoons (03 nos) and steel Gangways (03 nos) for providing Floating Terminal facilities in the river Krishna, Telangana in NW-4".
- Proposed locations of 3 nos Pontoons:
  - Nagarjuna Sagar Dam (NW-4),
  - Nagarjuna Konda (Island) (NW-4),
  - U/s of Srisailam Dam (NW-4) Local River Cruise.
- Tender Closing date: 22.02.2025.

Exhibit 4.9 Nagarjuna Sagar-Srisailam-Akkamahadevi Caves Proposed Route



### Cruise Circuit: Naya Ghat - Guptar Ghat on NW-40 (River Ghaghra) (11KM)- **DEVELOPMENT IN PROGRESS**

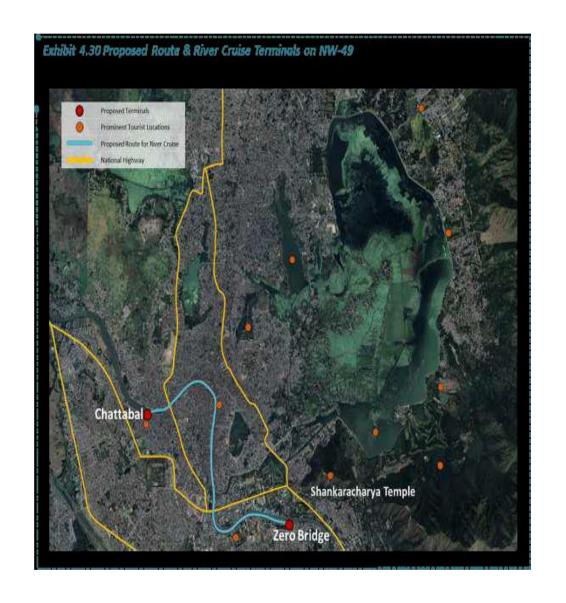
- ❖ Category: Local Ferry Cruise
- States Covered: Uttar Pradesh
- ❖ Status:
- Floating Jetty available.
- > Shore electric facility available.
- ➤ 1 Hybrid catamaran vessel (M.V. Guh) is available and being operated by U.P. tourism
- Dredging/Bandalling under progress
- Day navigational aids available

# Exhibit 4.27 Proposed Route & River Cruise Terminals on NW-40 Naya Ghat Proposed Terminals

Cruise Circuit: Zero bridge – Chattabal weir on NW-49 (River Jhelum), NW-26 (River Chenab), NW-84 (River Ravi)

#### **DEVELOPMENT IN PROGRESS**

- ❖ Category: Local Ferry Cruise
- States Covered: Jammu & Kashmir
- **Status**: Tendering under process.
- ➤ River Jhelum- has been declared as NW-49 from Sangam(Anantnag) to Wular Lake.
  - ☐ The entire stretch is being operationalized.
  - □ Provision of 7 floating jetties, fairway maintenance & Navigational Aids.
- > River Chenab (NW-26)-
  - ☐ Provision of 2 floating jetties.
- > River Ravi (NW-84)-
  - ☐ Provision of 1 floating jetties.



Cruise Circuit: Gaimukh – Panju Island on NW-53 (Vasai Creek and Ulhas River System)

#### **DEVELOPMENT IN PROGRESS**

❖ Category: Local Ferry Cruise

**States Covered:** Maharashtra

- **❖** Status:
- Navigational Aids considered in the scheme.
- Small boats run in this stretch.
- Jetties exists at Vasai-Mira Bhayandar and Panju Island.



- ❖ Cruise Circuit: Murud Janjira Padmagurg on NW-83 Rajpuri Creek) - DEVELOPMENT IN PROGRESS
- ❖ Category: Local Ferry Cruise
- States Covered: Maharashtra
- ❖ Status:
- Cruise Tourism infrastructure at Agardanda Fort (NW-83)
- > Already catered in the scheme for Maharashtra NWs



### Vrindavan to Mathura stretch) – 22 km - ACTION TAKEN FOR DEVELOPMENT

Category: Local Ferry Cruise

#### **DPR RECOMMENDATION:**

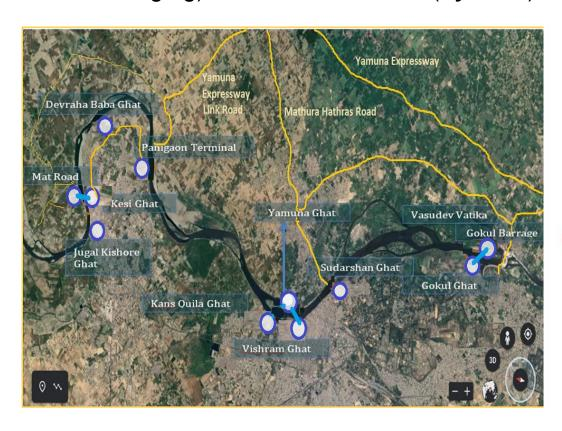
- Construction of jetties -11 jetties (08 nos. in Phase-1, 03 nos. in Phase-2)—Cost: Rs.18 Cr. (by IWAI)
- Shore facility (Cost: Rs. 8 Cr.) (by State Govt.)
- Fairway development (Maintenance dredging) Cost: Rs. 8.07 Cr. (by IWAI)

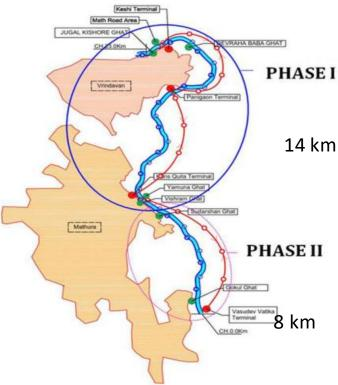
### Phase I Kans Quila Ghat ot Jugal Kishor Ghat (Approx. 14 km)

- 1. Vishram Ghat
- 2. Yamuna Ghat
- 3. Kans Quila Ghat
- 4. Panigaon Ghat
- 5. Devraha Baba Ghat
- 6. Keshi Ghat
- 7. Math Road Area Ghat
- 8. Jugal Kishor Ghat

### Phase II- Kans Quila to Gokul Barrage (Approx. 8 km)

- 1. Vasudev Vatika
- 2. Gokul Ghat
- 3. Sudharshan Ghat





# ACTION TO BE TAKEN 6 CIRCUITS

❖ Cruise Circuit: Britona Jetty-Aldona Jetty on NW-71 Mapusa / Moide River) - ACTION TO BE TAKEN FOR DEVELOPMENT

Category: Budget River Cruise

**States Covered:** Goa

❖ Status:

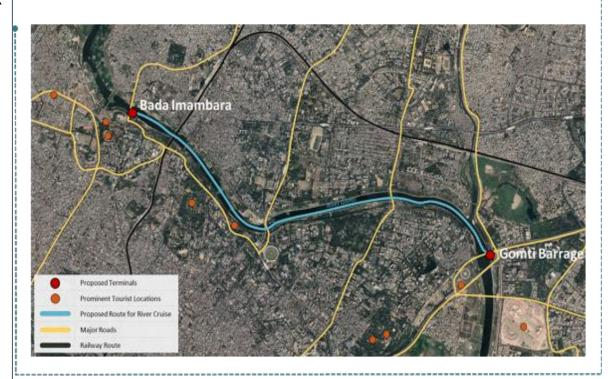
- No action taken as the NW is narrow.
- Dredging is being taken up at a few locations.
- ➤ Aldona is well connected by road and there are no major places of tourist interest.



### Cruise Circuit: Pucca Bridge - Gomti Barrage on NW-42 (Gomti River) - ACTION TO BE TAKEN FOR DEVELOPMENT

- ❖ Category: Local Ferry Cruise
- ❖ States Covered: Uttar Pradesh
- **❖** Status:
- > Jetty yet to be provided.

Exhibit 4.28 Proposed Route & River Cruise Terminals on NW-42



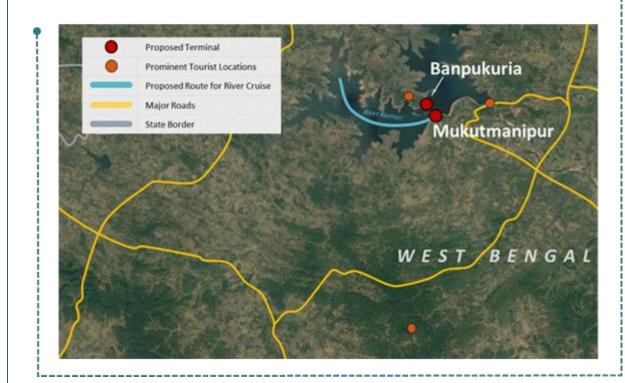
### Cruise Circuit: Mukutmanipur – Banpukurtia on NW-60 (Kumari River) (10 Km) - ACTION TO BE TAKEN UP FOR DEVELOPMENT

❖ Category: Local Ferry Cruise

States Covered: West Bengal

- Status/ Interventions by IWAI:
- > Two community jetties proposed at this location
- Land to be acquired for shore facilities.

Exhibit 4.32 Proposed Route & River Cruise Terminals on NW-60





- ❖ Cruise Circuit: Near Atal Setu Ranjit Sagar Dam on NW-84 (Ravi River) - ACTION TO BE TAKEN UP FOR DEVELOPMENT
- ❖ Category: Local Ferry Cruise
- ❖ States Covered: Jammu & Kashmir, Punjab
- ❖ Status:
- ➤ River Cruise Tourism proposed- 1 Jetty( Sohar)- Scheme approved, tender under approval.



❖ Cruise Circuit: Harihareshwar on NW-89 (Savitri River):
ACTION TO BE TAKEN UP FOR DEVELOPMENT

❖ Category: Local Ferry Cruise

**States Covered:** Maharashtra

**❖** Status:

- > Cruise tourism infrastructure at Harihareshwar on NW-89
- > Included in the scheme for Maharashtra NWs.

Exhibit 4.37 Proposed Route & River Cruise Terminals on NW-89





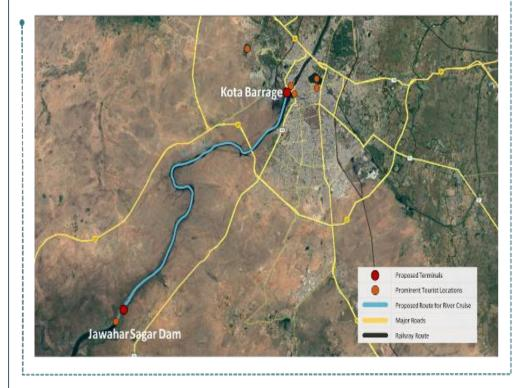
❖ Cruise Circuit: Kota Barrage – Jawahar Sagar Dam on River Chambal (Outside National Waterways): ACTION TO BE TAKEN UP FOR DEVELOPMENT

❖ States Covered: Rajasthan

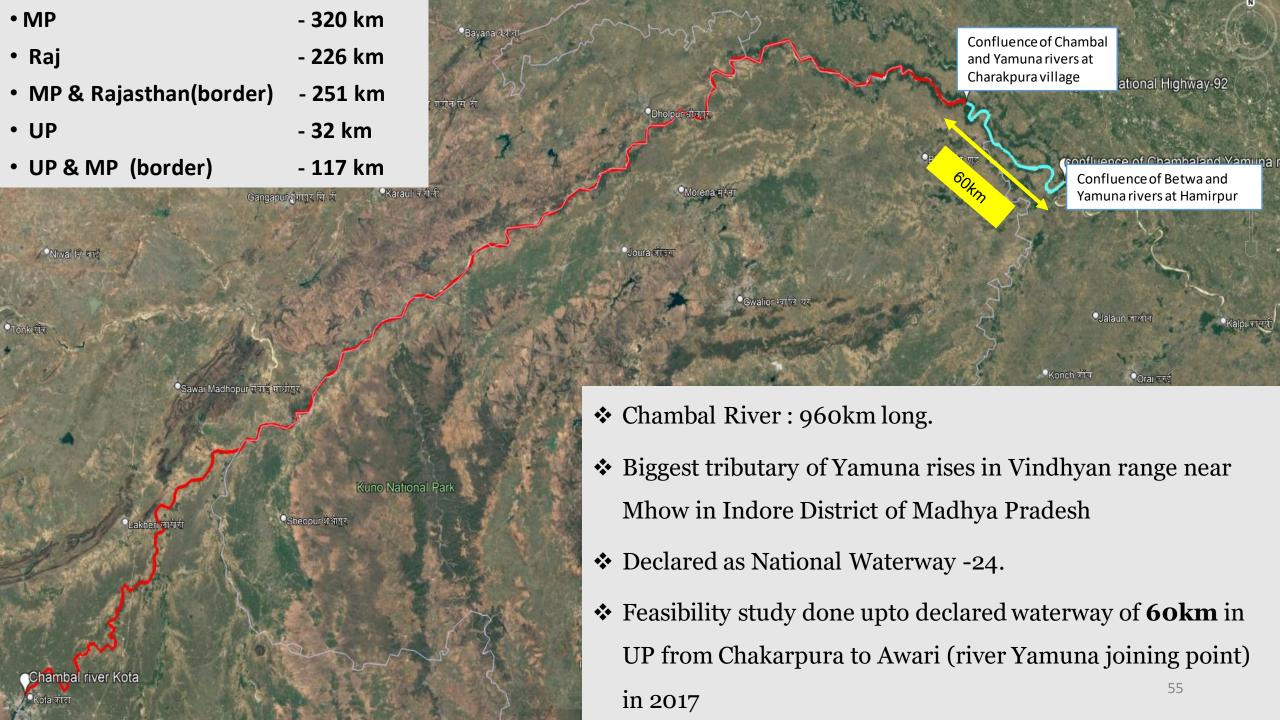
### ❖ Status:

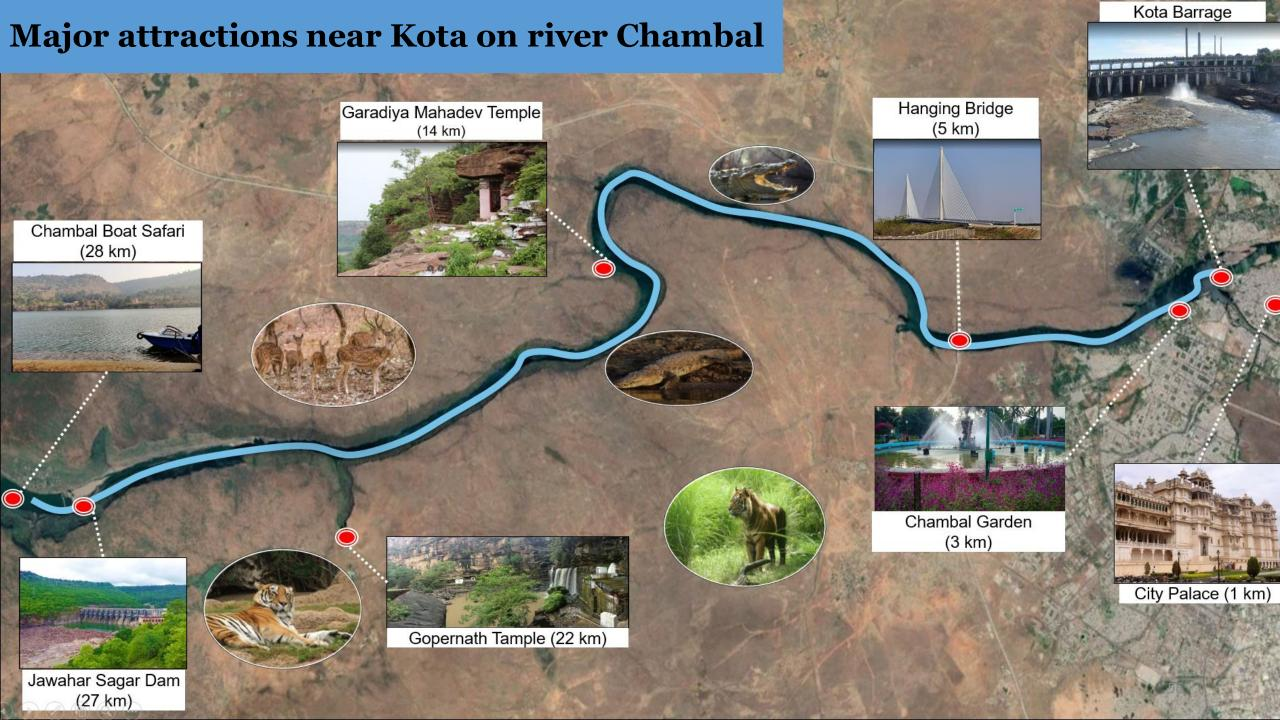
- On request of Govt. of Rajasthan, a joint site visit was conducted in September, 2021 to assess the feasibility of cruise tourism in u/s of Kota Barrage (13 km) in Kota, Rajasthan with the officials of Govt. of Rajasthan (not declared as National waterway).
- Total 13 km stretch from u/s of Kota Barrage up to Garadiya Mahadev found feasible for cruise boat operation.
- Report submitted to MoPSW on 09.03.2020
- Webinar conducted on 06.01.2021 with officials of MoPSW, IWAI and Govt. of Rajasthan. Outcome intimated to MoPSW on 12.01.2021.
- Govt. of Rajasthan was intimated by IWAI to extend all technical support in respect of jetties, surveys and related infrastructure vide D.O. dt. 19.01.2021.
- · Govt. of Rajasthan to respond on the same.

Exhibit 4.26 Proposed Route & River Cruise Terminals on River Chambal









### PROPOSED TO BE TAKEN UP FOR DEVELOPMENT

- ❖ Cruise Circuit: Upstream Morjim Colvale Dhargal Bridge on NW-25 (Chapora River), Goa- PROPOSED FOR DEVELOPMENT
- ❖ Category: Budget River Cruise
- ❖ States Covered: Goa
- ❖ Status:
  - ➤ 2 floating jetties in River Chapora(NW-25) for cruise tourism has been considered. The river cruise is proposed till Alorna Fort.
  - ➤ 3 floating Jetties proposed on NW-88(Sal river)



Cruise Circuit: Ashok Nagar – Thumbe Village on NW-43 (Gurupur River) & 74 (Netravathi River) – PROPOSED FOR DEVELOPMENT

❖ Category: Budget River Cruise

States Covered: Karnataka

**❖** Status:

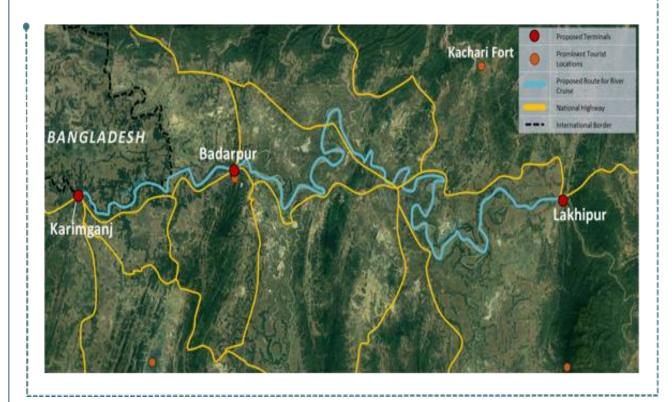
- > 3 pair (6 nos.) of jetties are proposed on existing route.
- Area is on the outskirts of city and the proposed area is near to New Mangalore Port.
- ➤ Thumbe on NW-74 (Netravati river) considered as there are few resorts in vicinity.



### TO BE REASSESSED FOR DEVELOPMENT

- ❖ Cruise Circuit: Lakhipur Badarpur Karimganj on NW-16 (Barak River) - ACTION TO BE TAKEN FOR DEVELOPMENT
- Category: Budget River Cruise
- States Covered: Assam
- Status: Feasibility to be re-assessed

Exhibit 4.13 Proposed Route & River Cruise Terminals on NW-16



- ❖ Cruise Circuit: Cortalim Rassaim Raia Sanvordem on NW 111 (Zuari River): TO BE RE-ASSESSED
- ❖ Category: Budget River Cruise
- \* States Covered: Goa
- ❖ Status: The suggested area is dotted with Shipyards and there are no specific places of tourist interest in this region



## ADDITIONAL CRUISE CIRCUITS CONSIDERED FOR DEVELOPMENT

### River Yamuna (NW110) Delhi - Sonia Vihar (Hanuman Temple) – Jagatpur (Shani Temple) – about 4 Km stretch for short ferry/cruise operations IWT Development Proposed

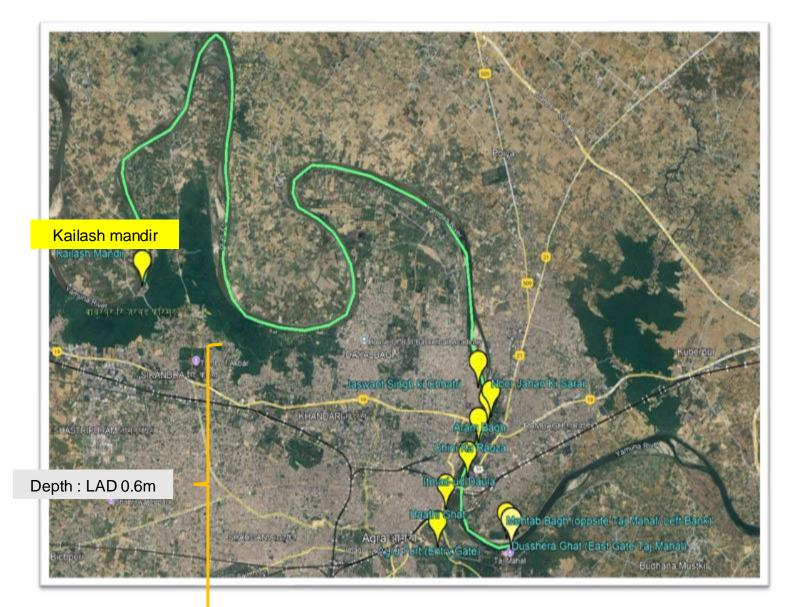
#	Intervention(s)	Key highlights	Impact
i.	2 HDPE jetties with shore facility	Capacity upto 50 people	River Cruise Promotion
ii.	2 Non-polluting cruise boats	<ul> <li>Solar/Electric Hybrid Cruise Boats – Zero Emission</li> <li>Seating capacity 20-30 Pax</li> </ul>	Tourist attraction
	_ rron ponomigorono boaro	<ul><li>Speed : 5-7 Knots</li><li>1.2 m (Maximum draft)</li></ul>	River Front     Development
iii.	1 Charging station	Charging point	Livelihood Promotion
iv.	Navigational Aids	Earmarked channel for vessel movement	

### Taj Mahal to Kailash Mandir stretch – 42km

S. No.	Place/Site	Observations / Remarks
2	Taj Mahal (Dushara Ghat) Mehtab Bagh	There is no ferry service available in this region as restricted by of the Archaeological Survey of India Opposite to Taj Mahal, known as
		Taj View Point
3	Agra Fort (Hathi Ghat)	, 0
4		General tourist spot
5	Noor Jahan ki Sarai	No tourism observed
6	Aram Bagh	General tourist spot
7	Itmad Ud Daulah	General tourist spot
8	Jaswant Singh Ki Chattri	No tourism observed
9	Kailash Mandir	Place for pilgrims at Mandir.

#### **Technical parameters**

- 1. Length of the stretch -42.00 Km (approx.)
- 2. Width- 200m-600m.
- 3. Depth- 0.60m to 3.0 m in lean season (approx)



### Status of works

Floating Jetties - 06 steel jetties installed and 02 HDPE jetties by June, 2025

- a. State Support Agreement (SSA) Signed by UP Govt. and submitted to MoPSW for vetting.
- **b.** Fairway Maintenance Maintenance dredging

NIT issued on 15.11.2024.

Technical bid opened on 27.12.2024.

Award of work by 30.01.2025.

- c. Onshore facilities —To be developed by State Govt. Necessary details shared.
- d. Ferry operations as per Delhi model.

STATE(S)	NAME OF NWS	RIVER CRUISE CIRCUITS
Andhra Pradesh	NW-79 (Pennar River)	Pavitra Sangamam local cruise
Andhra Pradesh, Telangana, Chhattisgarh, Karnataka, Tamil Nadu, Pudduchery and Maharashtra	NW-4 (Godavari river (Bhadrachalam to Rajahmundry & Bhadrachalam - Nashik), Kakinada Canal (Kakinada to Rajahmundry), Eluru Canal (Rajahmundry to Vijayawada), Krishna river (Wazirabad to Vijayawada & Wazirabad - Galagali), Commamur Canal (Vijayawada to Peddaganjam), North & South Buckingham Canals and Marakanam to Puducherry through Kaluvelly tank	Mahabalipuram- Ediyur Bridge Cooum River-Marina Beach Pulicat Lake Kalpakkam- Palar River Almatti Dam to Herkal (Overnight) Narayanpur Dam Tarlaguda-Bhadrakali Kaleswaram Sreepada Yelampalli Sriramsagar Kopargaon Nanded Paithan
Andhra Pradesh & Karnataka, Telangana	NW-104 (Tungabhadra River)	Sunkesula Barrage
	NW-66 (Mahi river)	Sindhort Dam -Kotna-Beach & Kadana Dam
Gujarat	NW-87 (Sabarmati river)	Dholka-Vataman & U/s of Sant Sarovar Dam

STATE(S)	NAME OF NWS	RIVER CRUISE CIRCUITS
Gujarat & Rajasthan	NW-48 (Jawai-Luni-Rann of Kutch River System)	Dholavira & Lakhpat Fort-Narayan Sarovar (MHA clearance is required)
Goa	NW-88 (Sal river)	Cavolossim-Betul Fort-Betul lighthouse
Jammu & Kashmir	NW-26 (Chenab river)	Reasi-Akhnoor
	NW-46 (Indus river)	Rambirpora-Karu
	NW-49 (Jhelum river)	Wular Lake to Pantha Chowk
Jharkhand	NW-56 (Kherkai river)	Connected with Jamshedpur(NW-96)
Kerala	NW-59 (Kottayam-Vaikom Canal)	Kumarakom
Kerala & Tamil Nadu	NW-13 (AVM Canal)	Poovar Lake
	NW-41 (Ghataprabha River)	Included in Almatti Dam circuit
	NW-67 (Malaprabha river)	Badami Caves, Pattakadl & Aihole
	NW-76 (Panchagangavali (Panchagangoli) River)	Kodi backwaters
Karnataka	NW-105 (Udayavara River)	Yadgir Fort

STATE(S)	NAME OF NWS	RIVER CRUISE CIRCUITS
	NW-11 (Arunawati - Aran River System)	Chincholi Dam
	NW-53 (Kalyan-Thane-Mumbai Waterway, Vasai Creek and Ulhas River System)	Urban Transport connecting Navi Mumbai Airport
Maharashtra	NW-85 (Revadanda Creek - Kundalika River System)	Revadanda Fort
	NW-70 (Manjara river)	Octopus Lake & Nizamsagar Dam
Telangana	NW-109 (Wainganga - Pranahita River System)	Sironcha- Kaleswaram
Odisha	NW-22 (Birupa - Badi Genguti - Brahmani River System)	Lalitgir-Udaigiri-Ratnagiri
	NW-23 (Budha Balanga)	Balasore-Hidden beach
	NW-64 (Mahanadi river)	Jobra
Odisha, Jharkhand & West Bengal	NW-96 (Subarnrekha River)	Pantei Ghat-Bhusandeswara-Bichitrapur Mangroves & Jamshedpur
Punjab & Himachal Pradesh	NW-17 (Beas river)	Religious circuits covering 4 gurudwaras
riaucsii	NW-98 (Sutlej river)	Naina Devi-Tattapani & Kiratpur Sahib-Anandpur Sahib

STATE(S)	NAME OF NWS	RIVER CRUISE CIRCUITS
Tamil Nadu	NW-20 (Bhawani river)	Sangameshwar
	NW-55 (Kaveri - Kollidam River System)	Chaidambaram-Pichavaram
	NW-75 (Palar river)	Already connected through Buckingham Canal
	NW-77 (Pazhyar river)	Manakudi
	NW-80 (Ponniyar river)	Cuddalore
	NW-99 (Tamaraparani River)	Punnaikayal and Tirunelveli
	NW-107 (Vaigai river)	Madurai
NWs in 24 States	35 NWs	47 new circuits

### **Cooperation required from State Government**

- To share the State Tourism Policy.
- Consent for MoUs for promotion of river cruise tourism.
- Implement regulations and policies that facilitate smooth operations of cruise lines while ensuring safety and compliance with maritime laws. This includes environmental regulations, security protocols, and passenger handling procedures.
- Ensure the safety and security of cruise passengers through effective monitoring, enforcement of safety standards, and emergency response plans.
- Collaborate with tourism boards and other stakeholders to market and promote cruise tourism.
- Facilitate the availability of essential services such as customs, immigration, health inspections, and other logistical support to ensure a smooth experience for cruise operators and passengers
- Promote sustainable tourism practices within the cruise industry by encouraging the use of eco-friendly technologies, reducing environmental impact, and supporting community-based tourism initiatives.
- Identify routes and cruise circuits to promote local cultural heritage, traditions, and tourist attractions along the cruise routes to enhance the tourist experience.
- Partner with cruise operators to develop packages and shore excursions that emphasize cultural experiences, such as guided tours, local performances, and culinary experiences



### Follow us:



iwai.nic.in



**@IWAI\_ShipMin** 



iwai\_shipmin\_india



IWAI\_ShipMin



**IWAI** 



@IWAI\_ShipMin

# **LIST OF 38 RIVER CRUISE CIRCUITS**

S.N.	National Waterway	Type	Proposed Routes
		LUXURY F	RIVER CRUISE - 7
1	NW 1	12 Nights / 13 Days	Kolkata - Varanasi
2	NW 2	10 Nights / 11 Days	Dhubri - Dibrugarh
3	NW 3	Nights / 11 Days	10 Kottappuram - Kollam
4	NW 97	4 Nights / 5 Days	Namkhana - Bhagabatpur - Sajnekhali - Hemnagar
6	NW 73*	5 Nights / 6 Days	Upstream SSD - Barwani
7	IBP	11 Nights / 12 Days	Kolkata - Dhaka

# **LIST OF 38 RIVER CRUISE CIRCUITS**

S.N	. National Waterway	Type	Proposed Routes	
		BUDGET F	RIVER CRUISE-13	
8	NW 4	2 Nights / 3 Days	Srisailam - Nagarjun Dam	
9	NW 5	2 Nights / 3 Days	Bhitarkarnika - Hukitola - Paradeep	
10	NW 8	1 Night / 2 Days	Alappuzha - Changanessary	
11	NW 9	1 Night / 2 Days	Alappuzha - Kodimatha	
12	NW 16	3 Nights / 4 Days	Lakhipur - Badarpur - Karimganj	
13	NW 25	1 Night / 2 Days	Morjim - Colvale Dhargal Bridge	
14	NW 43 & 74	1 Night / 2 Days	Ashok Nagar - Thumbe Village	
15	NW 51	1 Night / 2 Days	Beechanahalli - Beeramballi	
16	NW 52	1 Night / 2 Days	Karwar Port - Virje near Kadra Dam	
17	NW 71	1 Night / 2 Days	Britona Jetty - Aldona Jetty	
18	NW 90	1 Night / 2 Days	Honnavar Port - Gersoppa	
19	NW 100	1 Night	Dumas - Old Surat Castle	
20	NW 111	1 Night / 2 Days	Cortalim – Rassaim – Raia – Sanvordem	

# LIST OF 38 RIVER CRUISE CIRCUITS

S.N.	. National Waterway	Туре	Proposed Routes	
	LOCAL FERRY CRUISE-18			
21	NW 1	Day Cruise	Engineering College - Digha Bridge	
22	NW 4	Day Cruise	Polavaram - Pochavaram	
23	NW 4	Day Cruise	Srisailam - Akkamahadevi Caves	
24	NW 14	Day Cruise	Aradi - Nalitpatia - Khola	
25	NW 24	Day Cruise	Kota Barrage - Jawahar Sagar Dam	
26	NW 40	Day Cruise	Naya Ghat - Guptar Ghat	
27	NW 42	Day Cruise	Pucca Bridge - Gomti Barrage	
28	NW 47	Day Cruise	Mayapur - Kadamtala Ghat	
29	NW 49	Day Cruise	Zero Bridge - Chattabal Weir	
30	NW 53	Day Cruise	Gaimukh - Panju Island	
31	NW 60	Day Cruise	Mukutmanipur- Banpukuria	
32	NW 73	Floating Restaurant	Statue of Unity	
33	NW 83	Day Cruise	Murud - Janjira - Padmagurg	
34	NW 84	Day Cruise	Near Atal Setu - Ranjit Sagar Dam	
35	NW 87	Day Cruise	Gandhi Bridge, Ahmedabad - Nehru Bridge, Ahmedabad	
36	NW 89	Floating Restaurant	Harihareshwar	
37	NW 110	Day Cruise	Vishram Ghat, Mathura - Keshi Ghat, Mathura	
38	Chilika Lake	Day Cruise	Barkul - Kalijai - Nalaban - Nairi - Satapada	

S.N.	OPERATIONAL RIVER CRUISE CIRCUITS
1	KOLKATA - VARANASI ON NW-1
2	DHUBRI – DIBRUGARH ON NW-2
3	KOTTAPPURAM – KOLLAM ON NW-3
4	TOURISM JETTY PATTO – CHORAO ISLAND – OLD GOA – DIVAR ISLAND – TOLTO FERRY GHAT – CORTALIM ON NW-27 AND NW-68
5	NAMKHANA - BHAGABATPUR - SAJNEKHALI – HEMNAGAR ON NW-97
6	KOLKATA – BALI ISLAND ON IBP ROUTE
7	BHITIRKANIKA-HUKITOLA-PARADIP ON NW-5
8	ALAPUZHA AND CHANGANASSERY ON NW-8
9	ALAPUZHA AND KOTTAYAM (KODIMATHA – PALLOM) ON NW-9
10	ENGINEERING COLLEGE - DIGHA BRIDGE, PATNA ON NW-1 (RIVER GANGA)
11	ARADI - NALITPATIA - KHOLA ON NW-14
12	MAYAPUR - KADAMTALA GHAT ON NW-47
13	STATUE OF UNITY ON NW-73
14	GANDHI BRIDGE – NEHRU BRIDGE, AHMEDABAD ON NW-87
15	BARKUL - KALIJAI - NALABAN - NAIRI – SATAPADA ON CHILIKA LAKE (OUTSIDE NATIONAL WATERWAYS)

S.N.	DEVELOPMENT IN PROGRESS
1	Upstream Sardar Sarovar Dam- Barwani on NW-73 (River Narmada)
2	Nagarjuna Sagar Dam on NW-4
3	Beechanahalli – Beeramballi on NW-51
4	Karwar Port – Virje near Kadra Dam on NW-52
5	Honnavar Port – Gersopa on NW-90
6	Dumas – Old Surat Castle on NW 100
7	Pollavaram-Pochavaram on NW-4
8	Srisailam – Akkamahadevi Caves on NW-4
9	Naya Ghat - Guptar Ghat on NW-40 (River Ghaghra)
10	Zero bridge – Chattabal weir on NW-49
11	Gaimukh – Panju Island on NW-53
12	Murud – Janjira – Padmagurg on NW-83
13	Vishram Ghat, Mathura - Keshi Ghat, Mathura on NW-110 (Yamuna River)

S.N.	ACTION TO BE TAKEN UP FOR DEVELOPMENT
1	Britona Jetty – Aldona Jetty on NW-71
ı	Britoria Jetty – Aldoria Jetty Ori 1999-7 1
2	Pucca Bridge - Gomti Barrage on NW-42 (Gomati River)
3	Mukutmanipur – Banpukurtia on NW- 60
4	Near Atal Setu – Ranjit Sagar Dam on NW-84
5	Harihareshwar on NW-89
6	Kota Barrage – Jawahar Sagar Dam on River Chambal (Outside National Waterways)
7	Upstream Morjim – Colvale Dhargal Bridge on NW-25
8	Ashok Nagar – Thumbe Village on NW-43 & 74

S.N.	TO BE RE-ASSESSED
1	Cortalim – Rassaim – Raia – Sanvordem on NW 111
2	Lakhipur - Badarpur – Karimganj on NW-16

# Cruise operations on National Waterways 1

# River Cruises plying on NW-1





## **Infrastructure Development**

- Construction of 60 community jetties under JMVP- 49 already completed
- Cruise terminal at Varanasi & other terminals at Patna, Sahibganj, Kalughat, Kolkata.

<b>Vessels Operators</b>	Cruise Vessels		
<ul><li>The Assam Beng</li></ul>	al • ABN Rajmahal		
Navigation Co	<ul><li>ABN Sukapa*</li></ul>		
<ul> <li>Vivada Inlar</li> </ul>	nd <b>•</b> MV Millennium		
Waterways	<ul> <li>MV Paramhamsa</li> </ul>		
	<ul> <li>MV Matsyakanya</li> </ul>		
	<ul> <li>MV The Auspicious</li> </ul>		
	<ul> <li>MV Jaladuta</li> </ul>		
<ul> <li>Heritage River Journe</li> </ul>	ys • MV Ganga Vilas*		
Pvt. Ltd	<ul> <li>MV Ganges Voyager-I</li> </ul>		
	<ul> <li>MV Ganges Voyager-II</li> </ul>		
	<ul> <li>RV Bengal Ganga</li> </ul>		

<sup>\*</sup> vessels operates on more than one NWs

# Cruise operations on National Waterways 2

# **River Cruises plying on NW-2**





# **Infrastructure Development**

 10 Passenger terminals by IWAI and 4 terminals through financial assistance from Ministry of Tourism

	Vessels Operators	Crui	se Vessels
	Adventure Resort & Cruises	•	MV Mahabaahu
•	The Assam Bengal Navigation	Co •	Charaidew-I
		•	Charaidew-II*
		•	MV Sukapha*
•	Jungle Travels India Pvt. Ltd	•	MV Rudra Singha-I
			MV Rudra Singha-II
•	Pandaw Cruises & Pvt. Ltd	•	RV KINDAT PANDAW
•	Heritage River Journeys Pvt. I	_td •	MV Ganga Vilas*
•	Brahmaputra Cruise Pvt. Ltd	•	MV Manashputra
•	Brahmaputra Pearls		MV Mukuta
•	Bogibeel Eco Tourism Enterpr	ise •	MV Kanchanjangha
•	Jolporee Tour & Travel		MV Jolporee
•	Sofia Navigation Cruises Pvt.	Ltd.	MV Kohuwa Bon
	S. B. OM		M.B OMM

# Cruise operations on National Waterways 3 & 8

### River Cruise plying on NW-3 & 8



### **Infrastructure Development**

- Thanneermukkom lock gate is operational
- Kerala State irrigation department is widening the Thrikkunnapuzha lock gate
- River cruise movement from Kochi to Kollam will be possible once both the lock gates in NW-3 are operational.

#### **Vessels Operators**

Adventure Resort 8
Cruises

#### **Cruise Vessels**

MV Vaikom

# Cruise operations on National Waterways 97

### **River Cruises plying on NW-97**



### **Infrastructure Development**

• 10 tourist jetties have been constructed by State Government in Sundarbans

### **Vessel Operators**

#### **Cruise Vessels**

- Heritage River Journeys
   Private Ltd.
- Pandaw Cruises & Pvt. Ltd.
- The Assam Bengal Navigation Co
- MK Shipping/Kanishka Shipping

- MV Ganga Vilas\*
- RV KINDAT PANDAW\*
- MV Charaidew-II\*
- MV Razarhat-C BD Flag Tourist Vessel

<sup>\*</sup> vessels operates on more than one NWs

# Cruise operations on Indo-Bangla Protocol Route

## **River Cruises plying on IBP Route**



#### **Cruise Vessels**

- Cruise tourism on IBP Route commenced in March 2019 when RV Bengal Ganga was flagged-off from Kolkata and MV Madhumati flagged-off from Dhaka.
- World's longest river Cruise, MV Ganga Vilas from Varanasi to Dhibrugarh launched in Jan 2023.
- 14 cruise voyages has been performed so far.
- Customs and Immigration: SOP in place.

#### **Vessel Operators**

- Heritage River Journeys Private Ltd.
- Pandaw Cruises & Pvt. Ltd.
- The Assam Bengal Navigation Co
- MK Shipping/Kanishka Shipping

#### **Cruise Vessels**

- MV Ganga Vilas\*
- RV KINDAT PANDAW\*
- MV Charaidew-II\*
- MV Razarhat-C BD Flag Tourist Vessel

<sup>\*</sup> vessels operates on more than one NWs