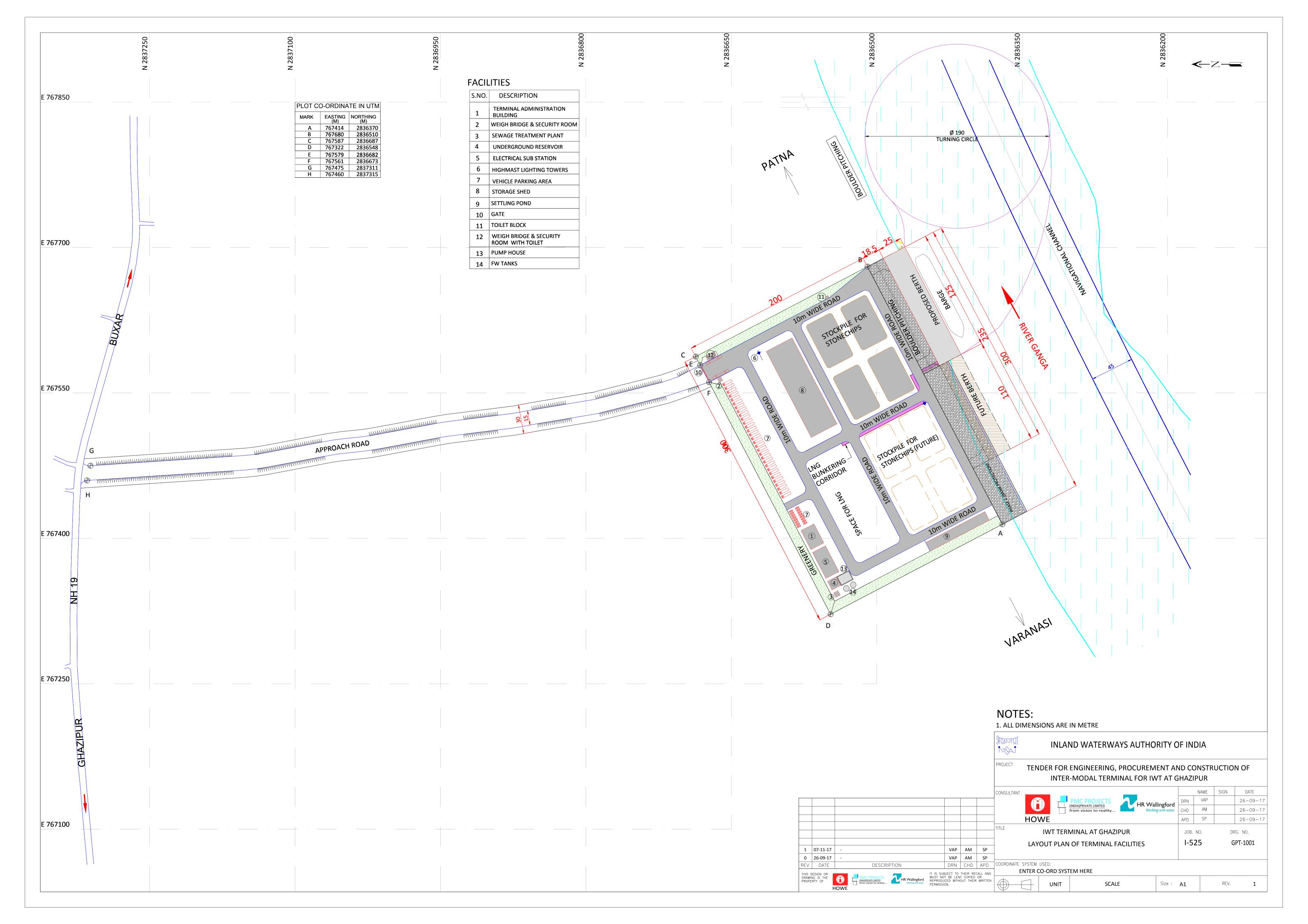
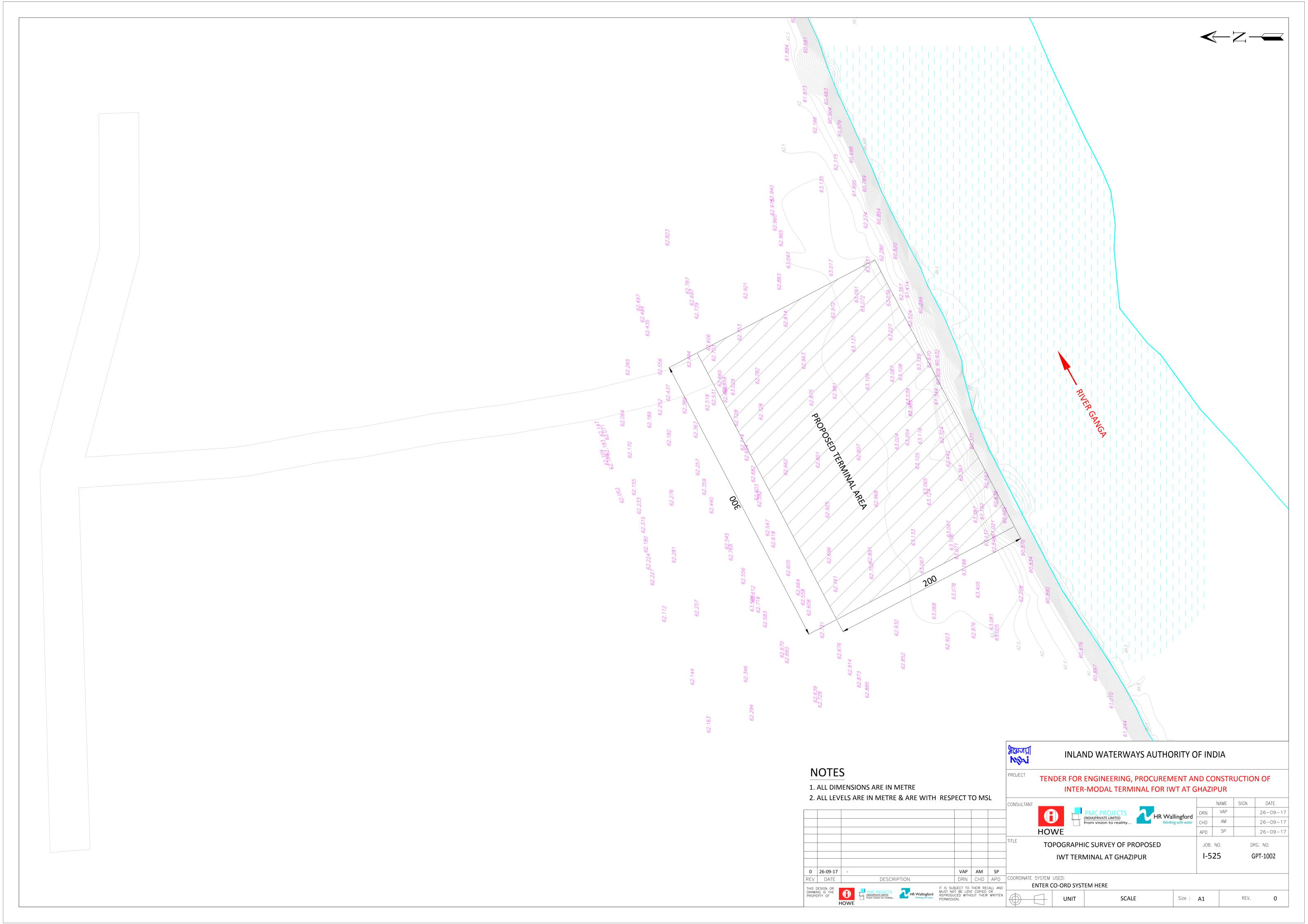
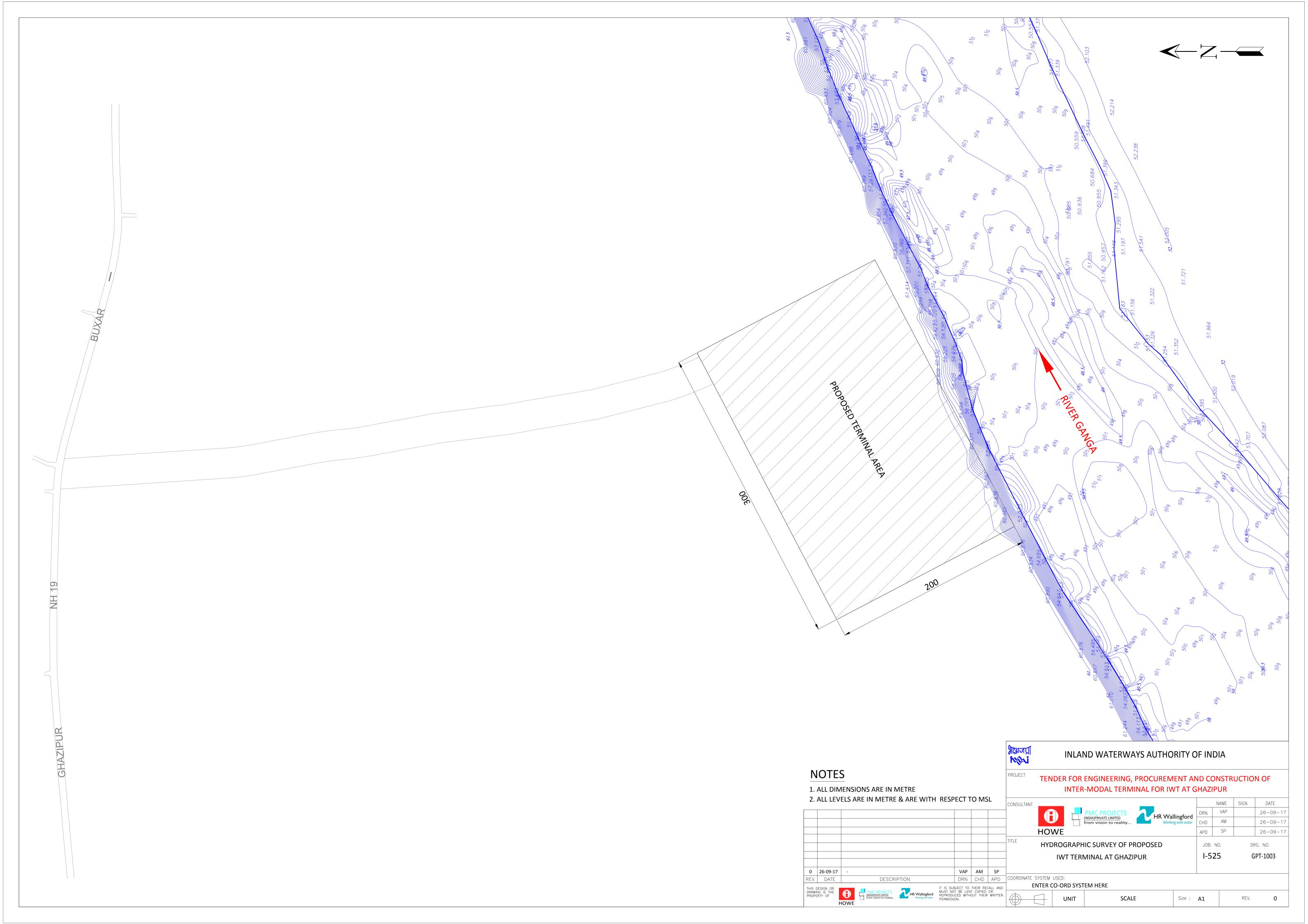
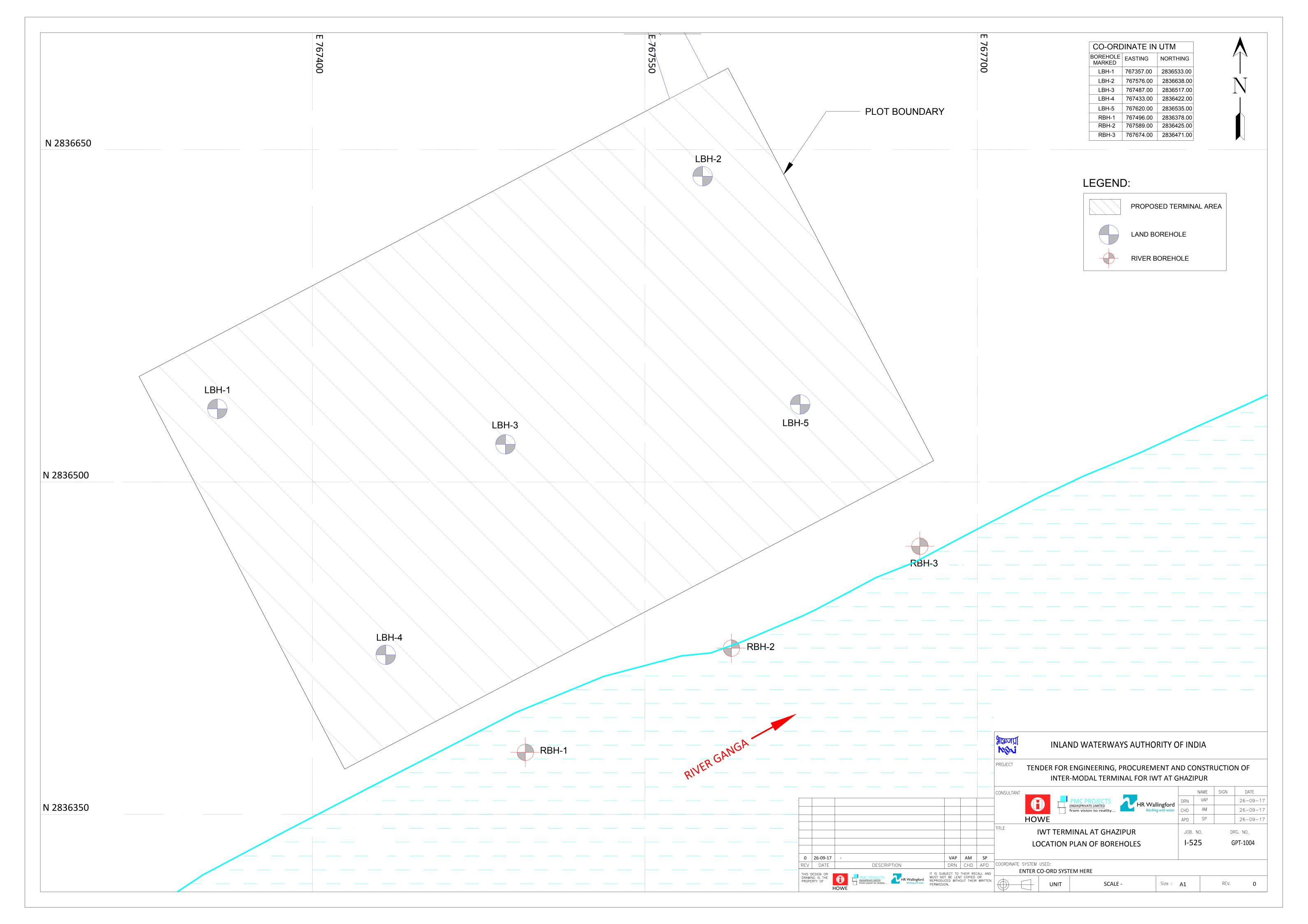
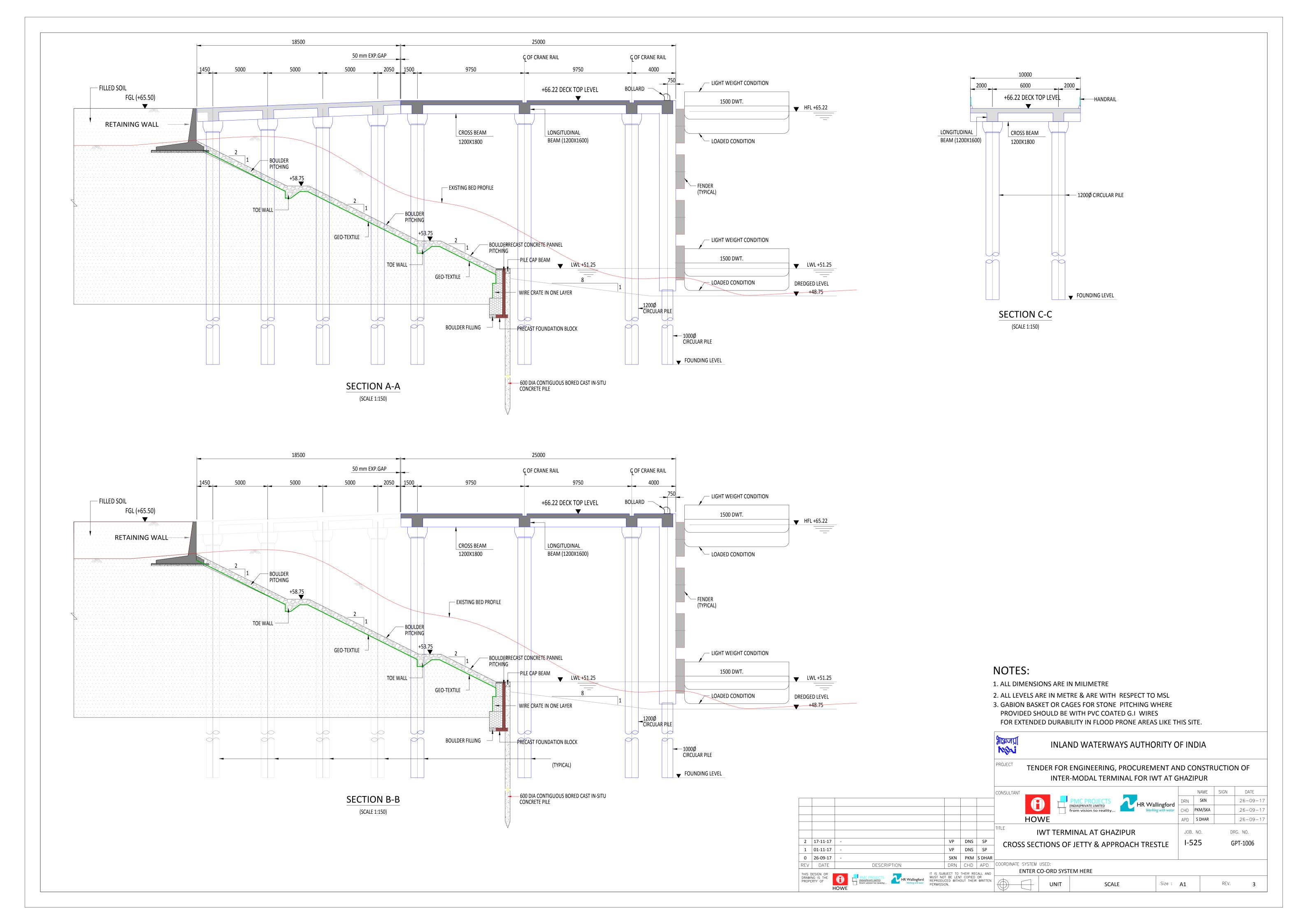
I-525 GHAZIPUR TERMINAL - TENDER DRAWING LIST		
S. NO.	DWG. NO.	TITLE
1	I-525/GPT/1001	LAYOUT PLAN OF TERMINAL FACILITIES
2	I-525/GPT/1002	TOPOGRAPHIC SURVEY
3	I-525/GPT/1003	HYDROGRAPHIC SURVEY
4	I-525/GPT/1004	LOCATION PLAN OF BOREHOLES
5	I-525/GPT/1005	GENERAL ARRANGEMENT OF JETTY & APPROACH TRESTLE
6	I-525/GPT/1006	CROSS SECTIONS OF JETTY & APPROACH TRESTLE
7	I-525/GPT/1007	TYPICAL DETAIL OF SHORE PROTECTION WORK
8	I-525/GPT/1008	TYPICAL LAYOUT OF TERMINAL ADMINISTRATION BUILDING
9	I-525/GPT/1009	ELEVATIONS OF TERMINAL ADMINISTRATION BUILDING
10	I-525/GPT/1010	LAYOUT & ELEVATIONS OF WEIGH BRIDGE CONTROL CABIN & SECURITY OFFICE
11	I-525/GPT/1011	LAYOUT & ELEVATIONS OF WEIGH BRIDGE CONTROL CABIN & SECURITY OFFICE WITH TOILET
12	I-525/GPT/1012	SUB STATION EQUIPMENT LAYOUT
13	I-525/GPT/1013	TYPICAL LAYOUT & ELEVATION OF TOILET BLOCK
14	I-525/GPT/1014	LAYOUT & ELEVATIONS OF COVERED STORAGE SHED
15	I-525/GPT/1015	LAYOUT & TYPICAL CROSS SECTIONS OF INTERNAL ROADS
16	I-525/GPT/1016	LAYOUT OF WATER SUPPLY SYSTEM
17	I-525/GPT/1017	LAYOUT OF STORM WATER DRAINAGE SYSTEM
18	I-525/GPT/1018	TYPICAL DETAILS OF GATE COMPLEX
19	I-525/GPT/1019	DETAIL OF BOUNDARY WALL WITH FENCING
20	I-525/GPT/1020	POWER SINGLE LINE DIAGRAM
21	I-525/GPT/1021	HIGH MAST & CABLE ROUTE
22	I-525/GPT/1022	LAYOUT OF FIRE FIGHTING SYSTEM
23	I-525/GPT/1023	DREDGING AREA
24	I-525/GPT/1024 (SHEET -1)	BERTHING APPURTENANCES DETAILS
25	I-525/GPT/1024 (SHEET -2)	BERTHING APPURTENANCES DETAILS
26	I-525/GPT/1025	CONSTRUCTION METHODOLOGY PLAN & CROSS SECTION
27	I-525/GPT/1026	LAYOUT AND DETAILS OF END BUFFER, JACKING PLATE & STORM ANCHORE




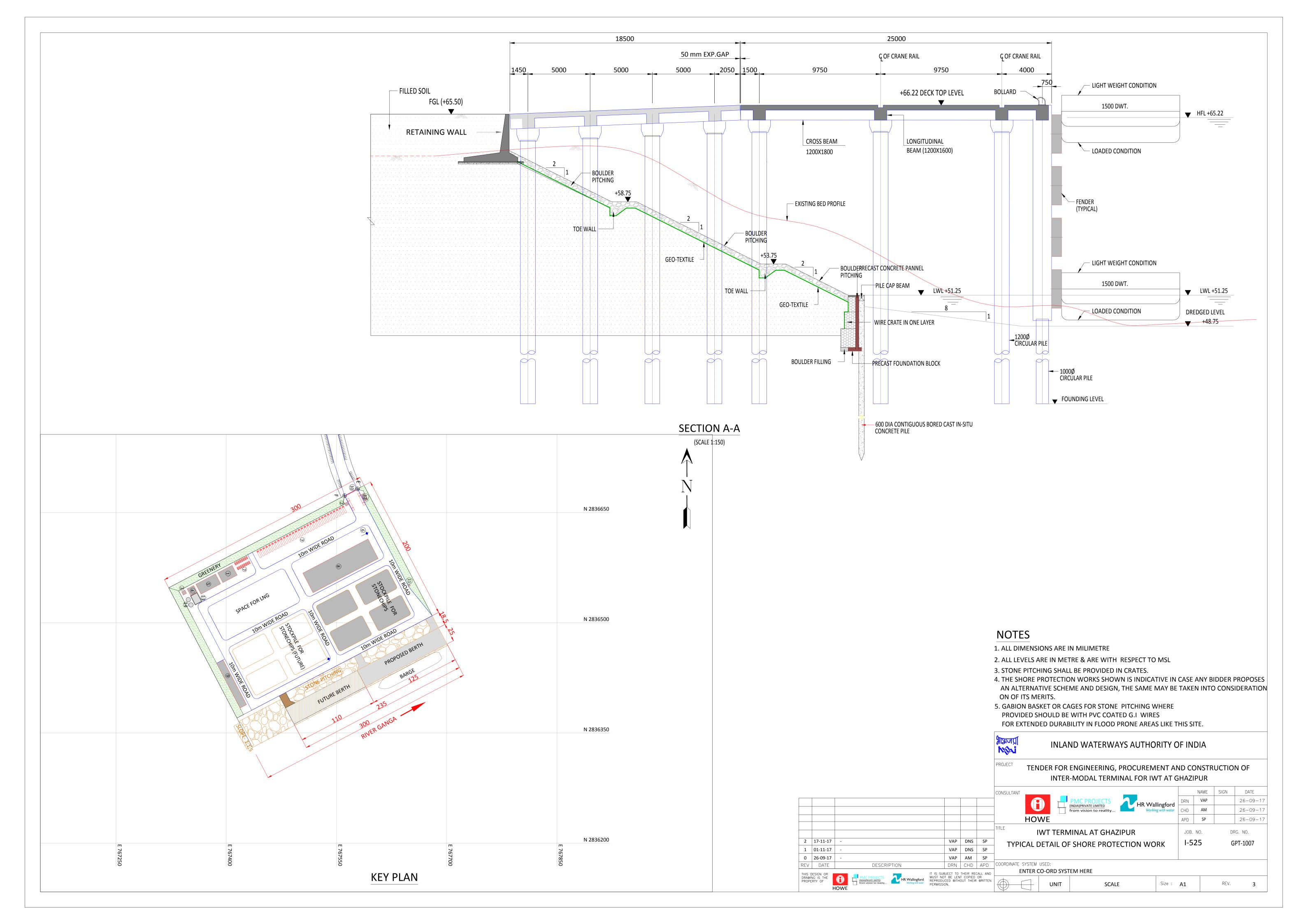


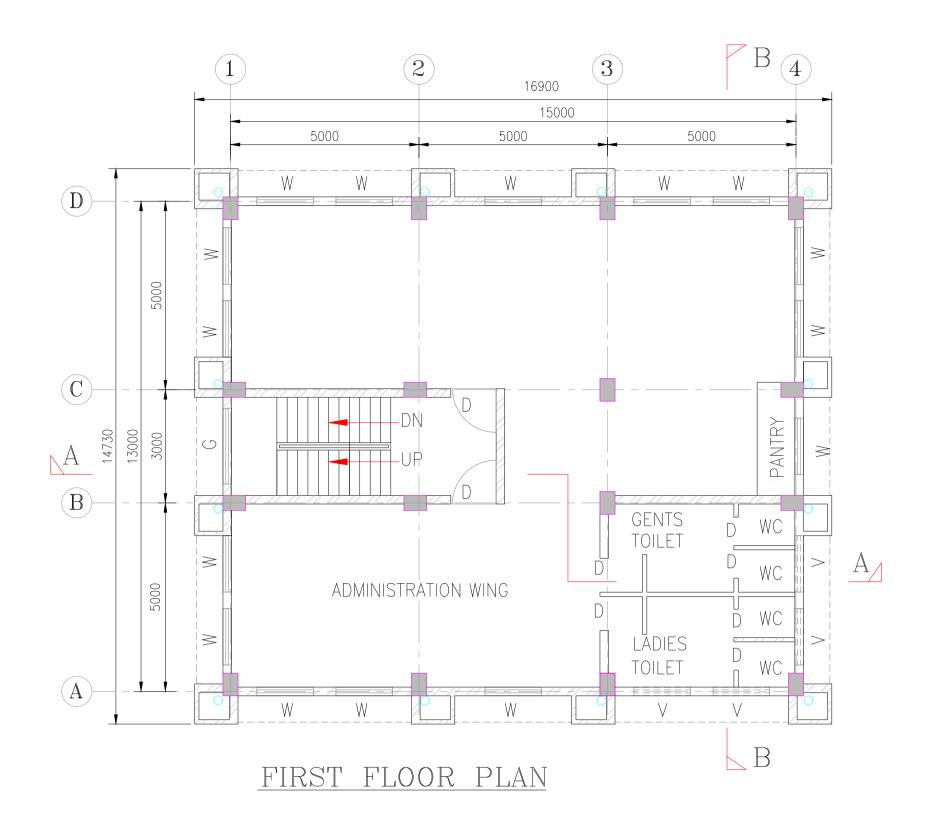


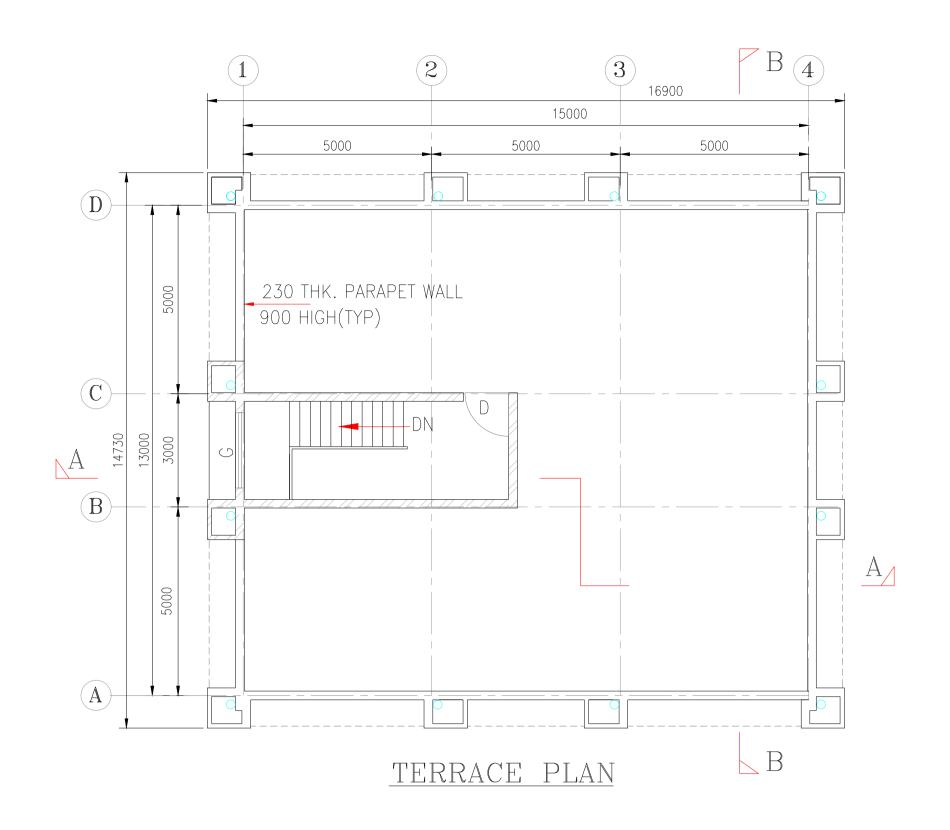


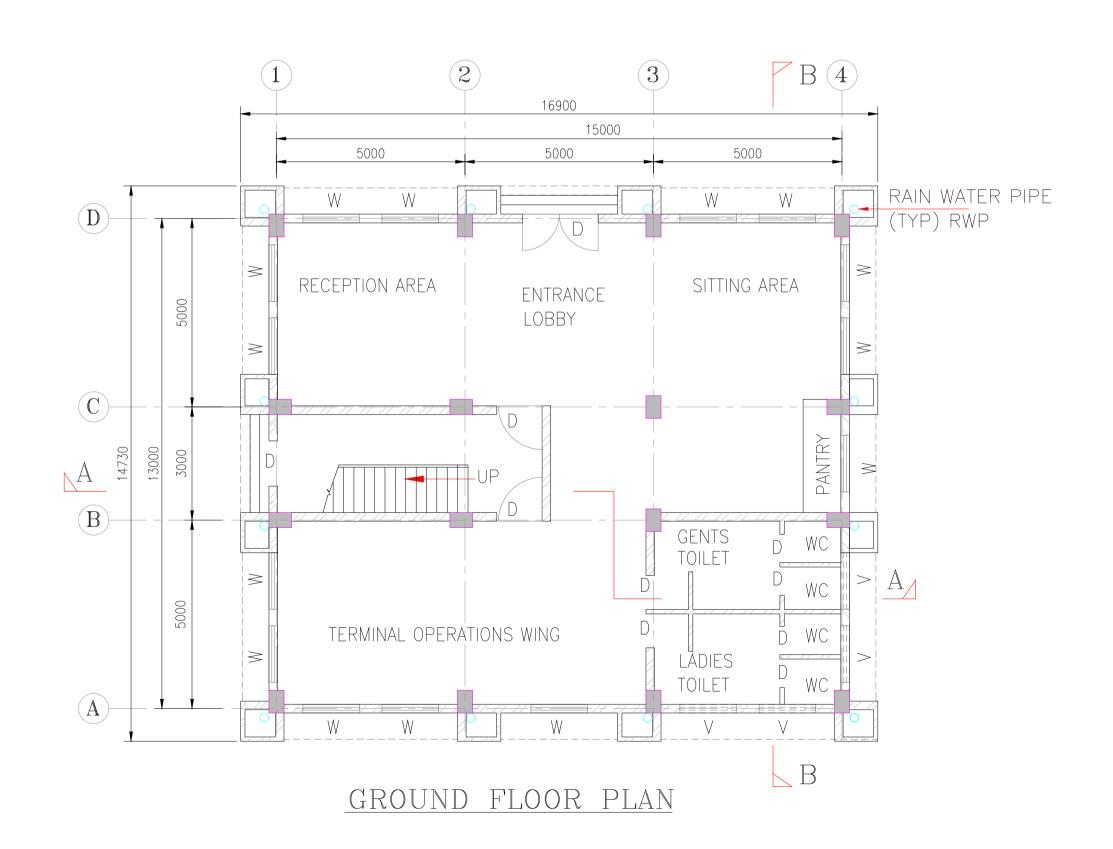








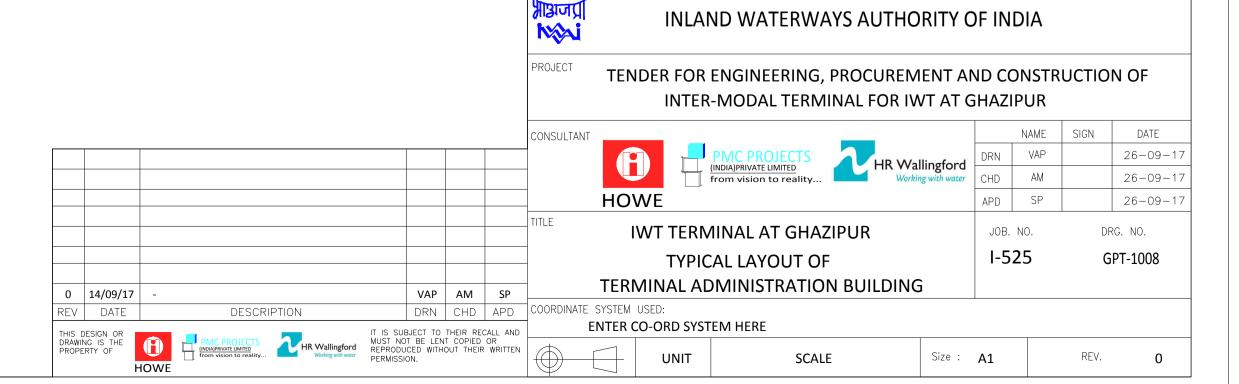


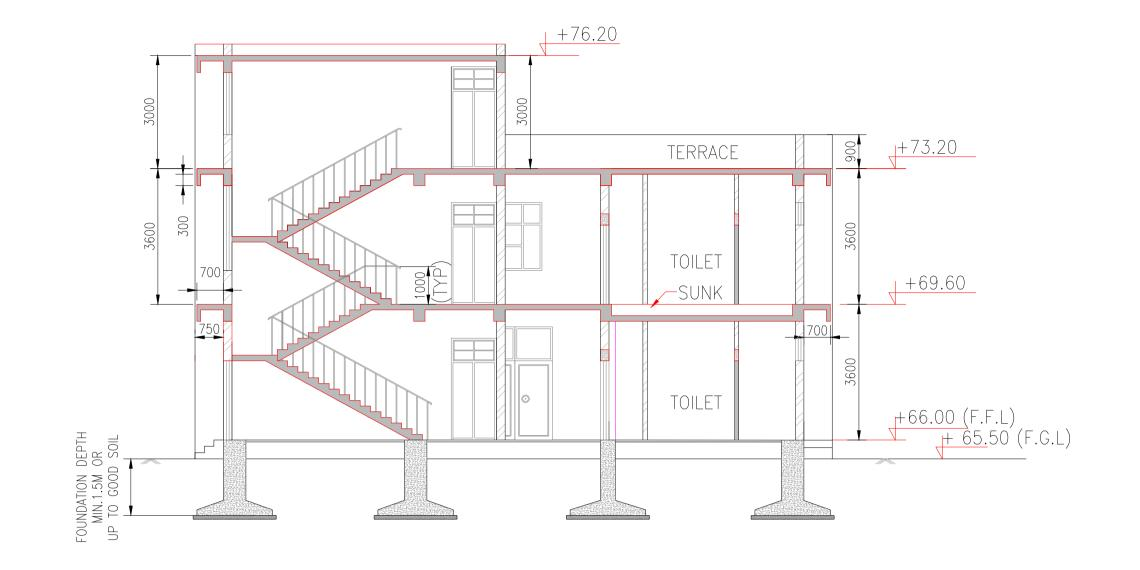




## **NOTES**

- 1. ALL DIMENSIONS ARE IN MILIMETERS
- 2. ALL LEVELS ARE IN METERS & ARE WITH RESPECT TO MSL

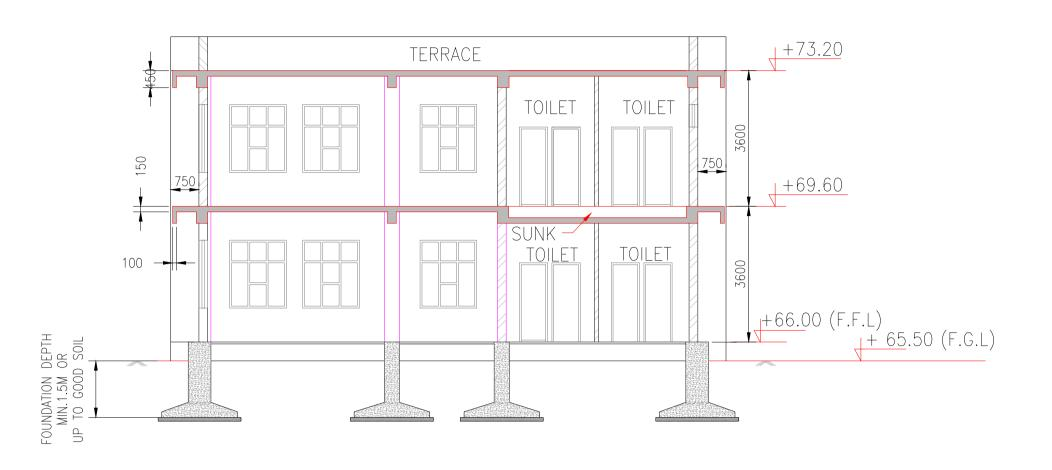




SECTION A-A



FRONT ELEVATION



<u>SECTION B-B</u>



REAR ELEVATION

F.G.L.-FINISH GROUND LEVEL


F.F.L.-FINISH FLOOR LEVEL

## **NOTES**

1. ALL DIMENSIONS ARE IN MILIMETERS

2. ALL LEVELS ARE IN METERS & ARE WITH RESPECT TO MSL





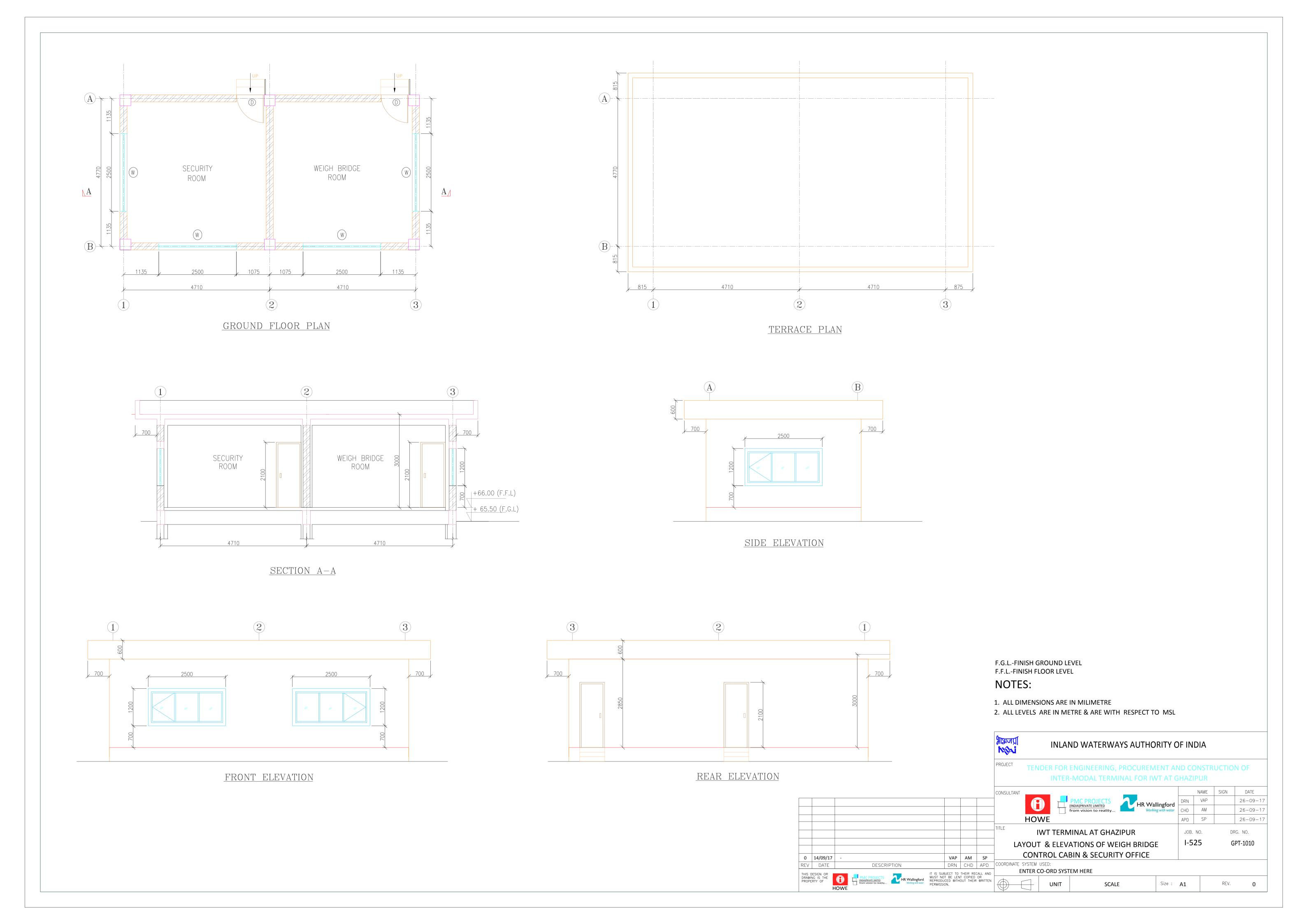
IWT TERMINAL AT GHAZIPUR JOB. NO. I-525 **ELEVATIONS OF** TERMINAL ADMINISTRATION BUILDING


ENTER CO-ORD SYSTEM HERE

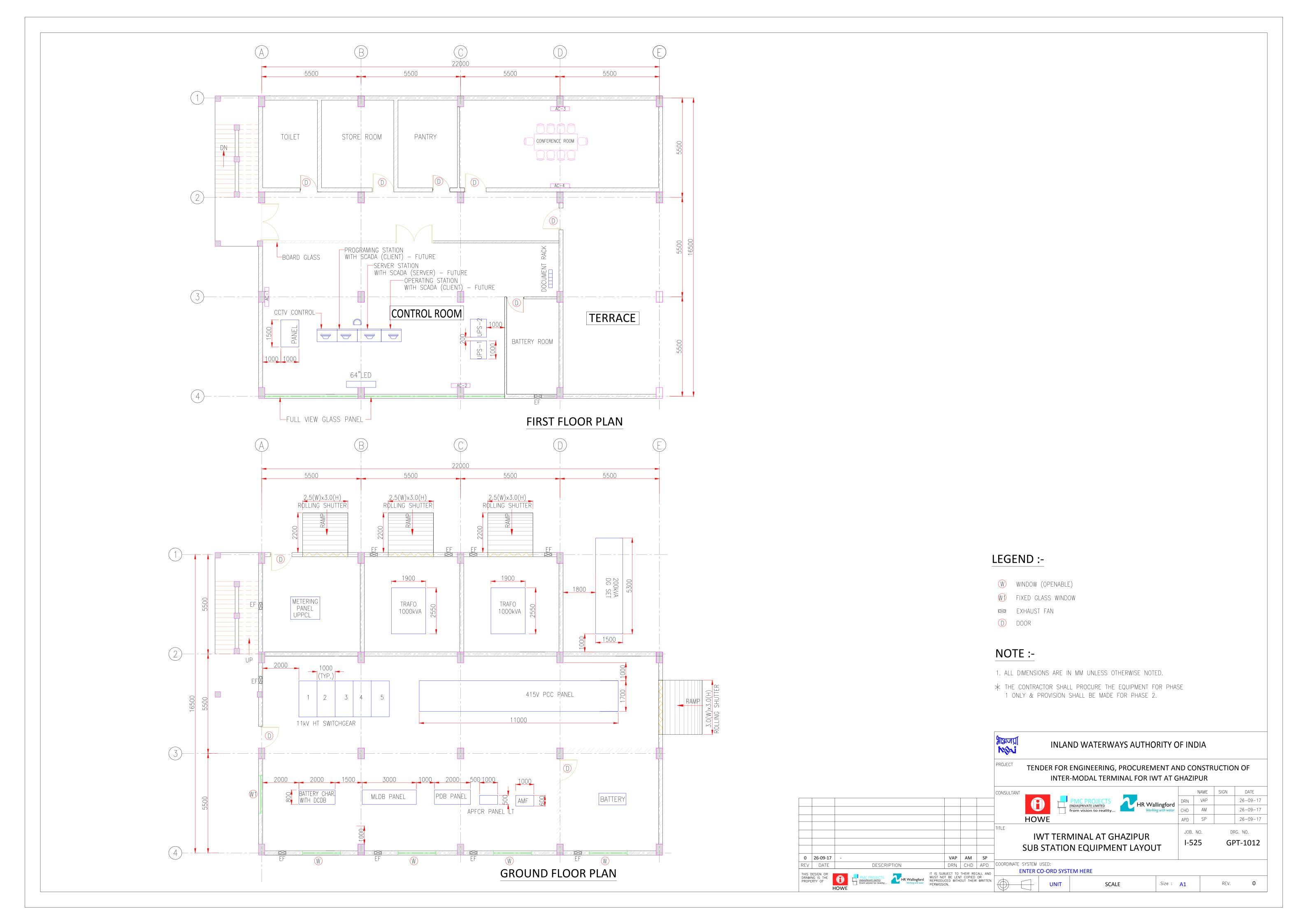
SCALE Size: A1 REV.

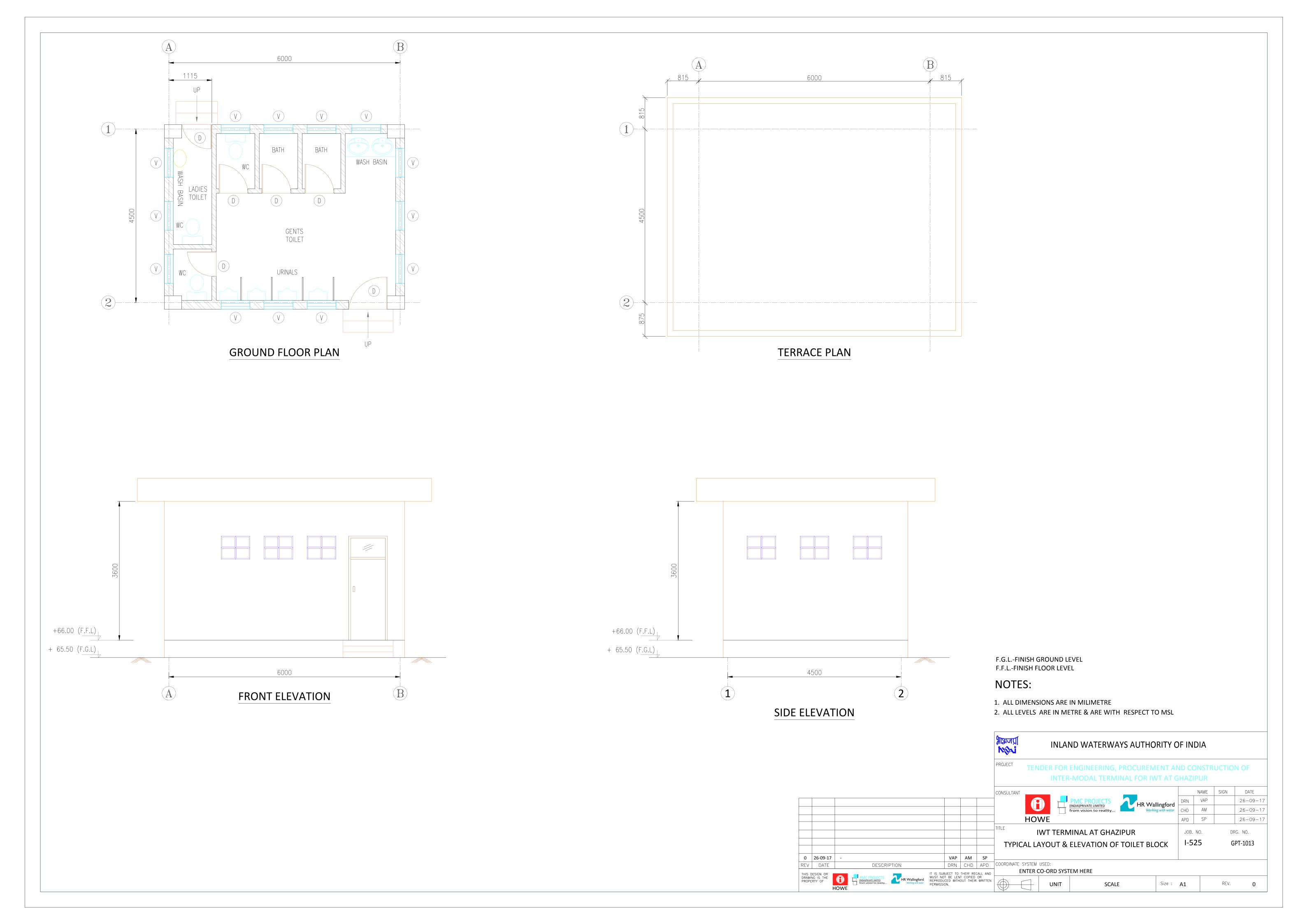
DRG. NO.

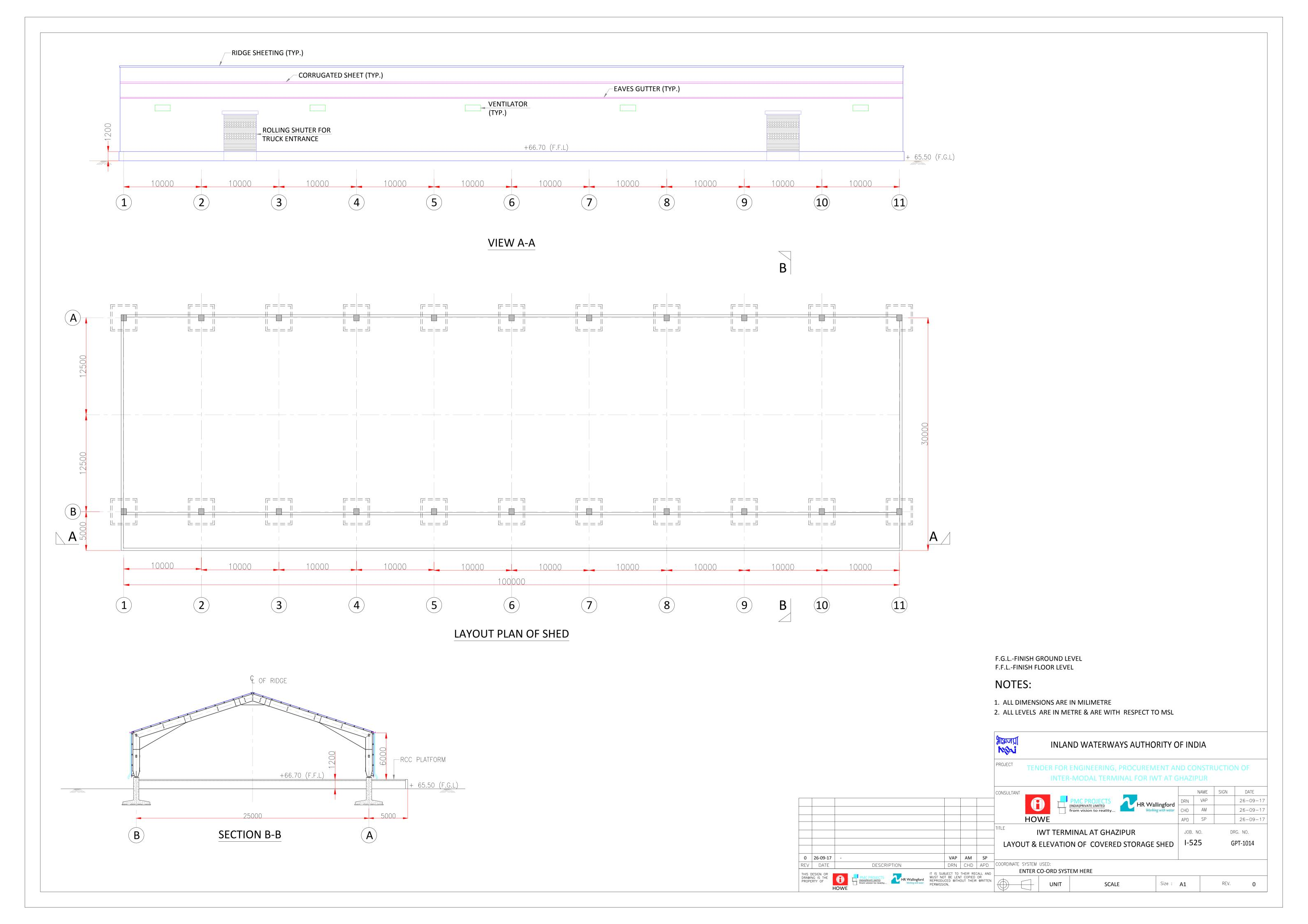
GPT-1009

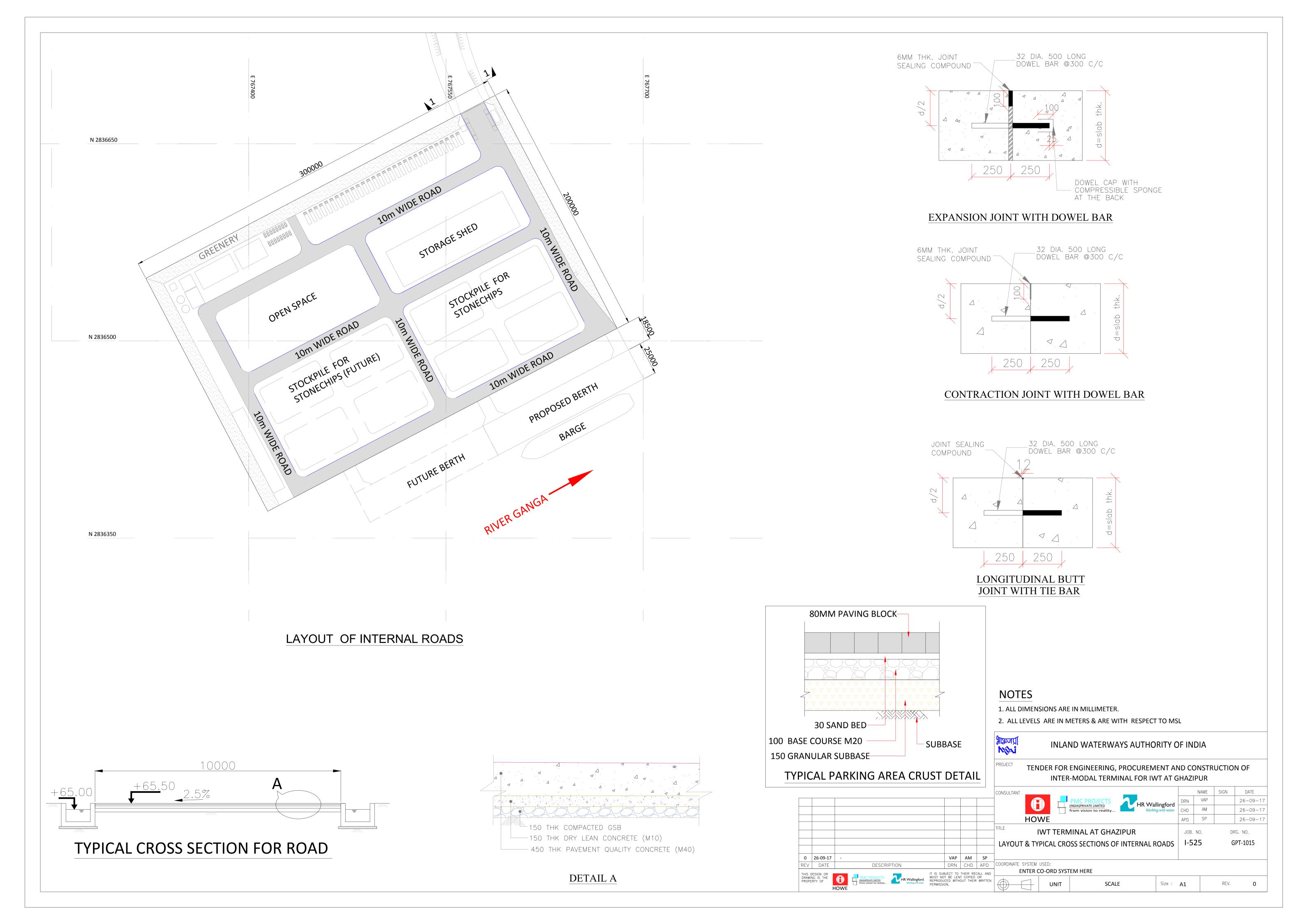


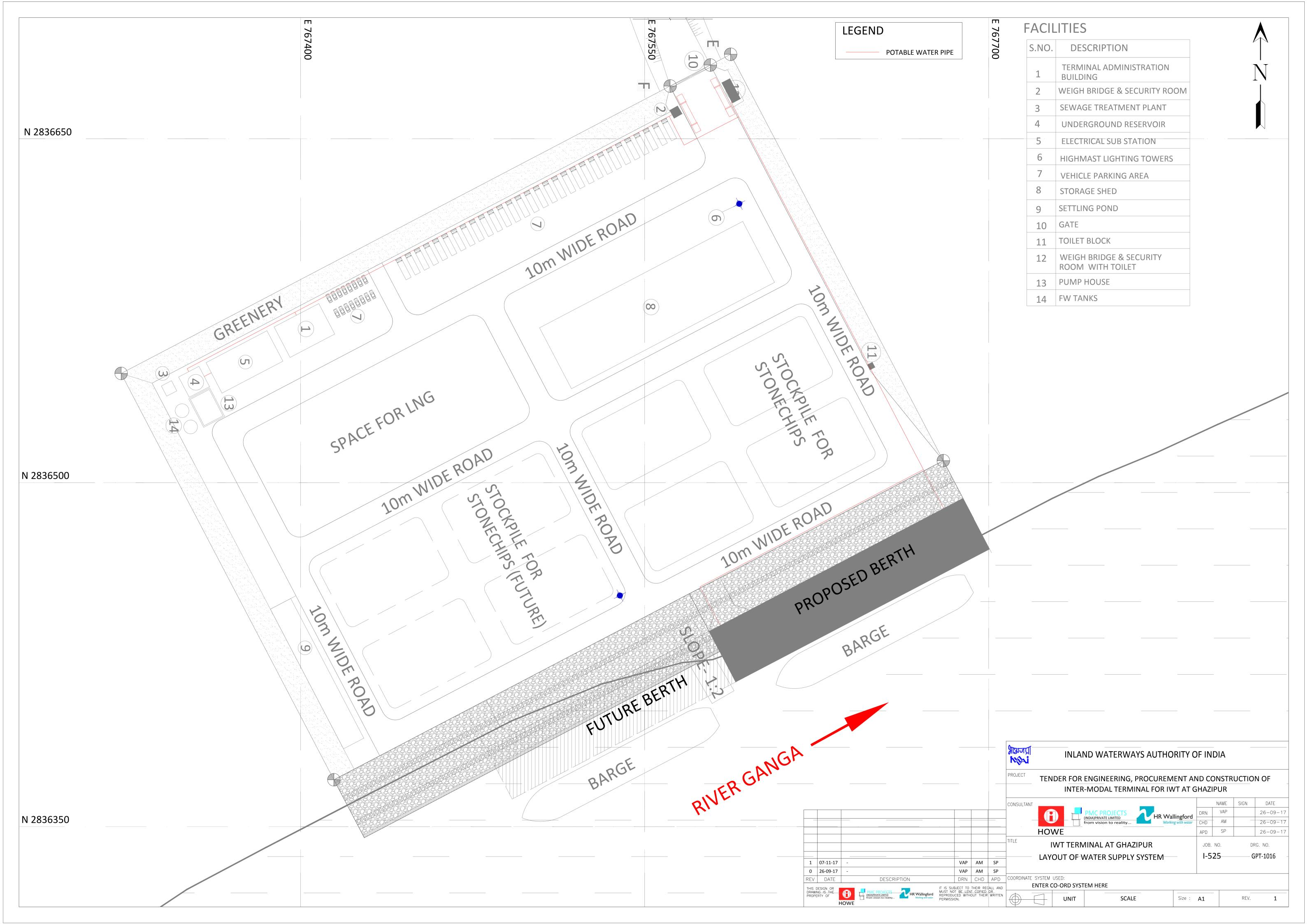


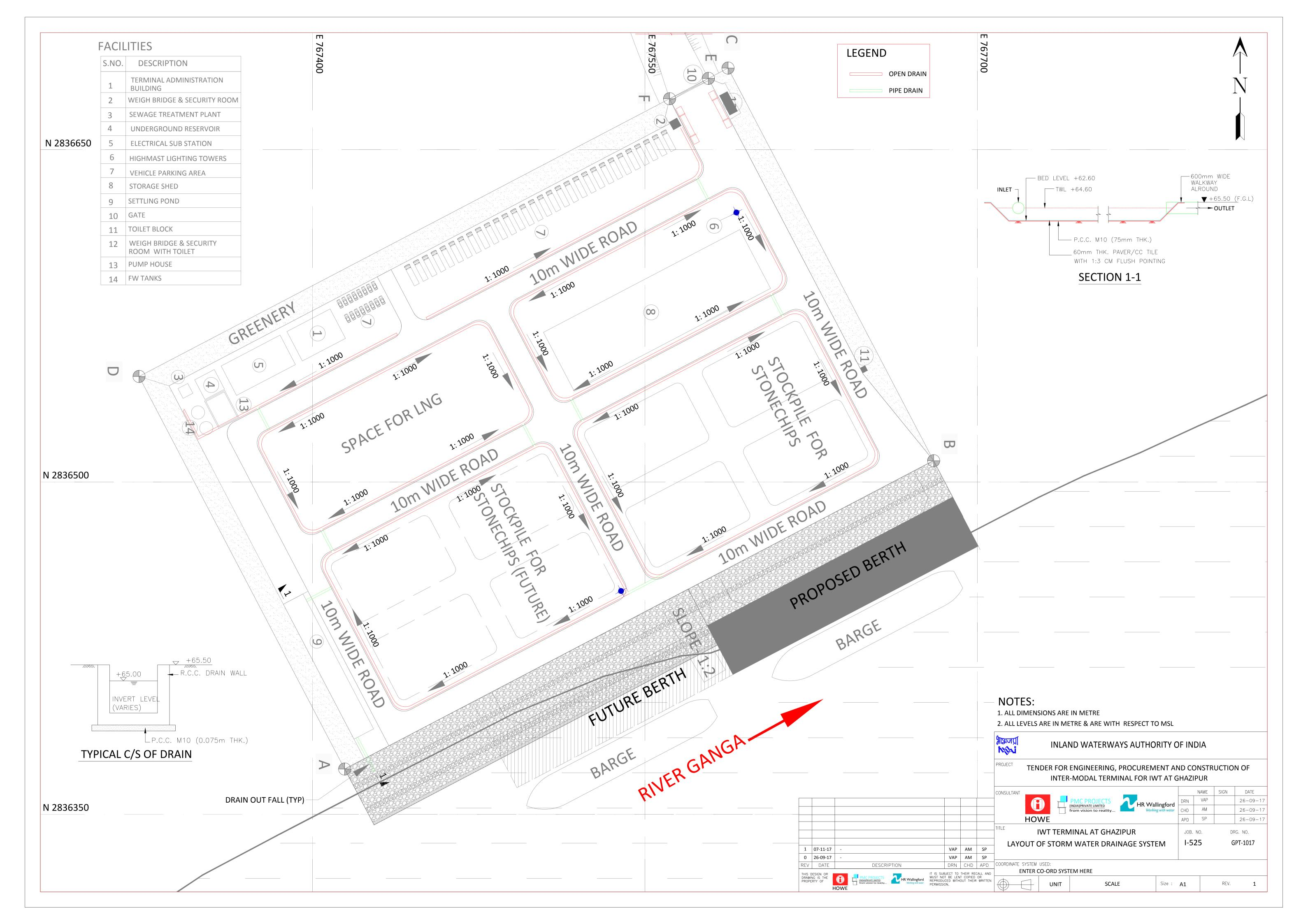


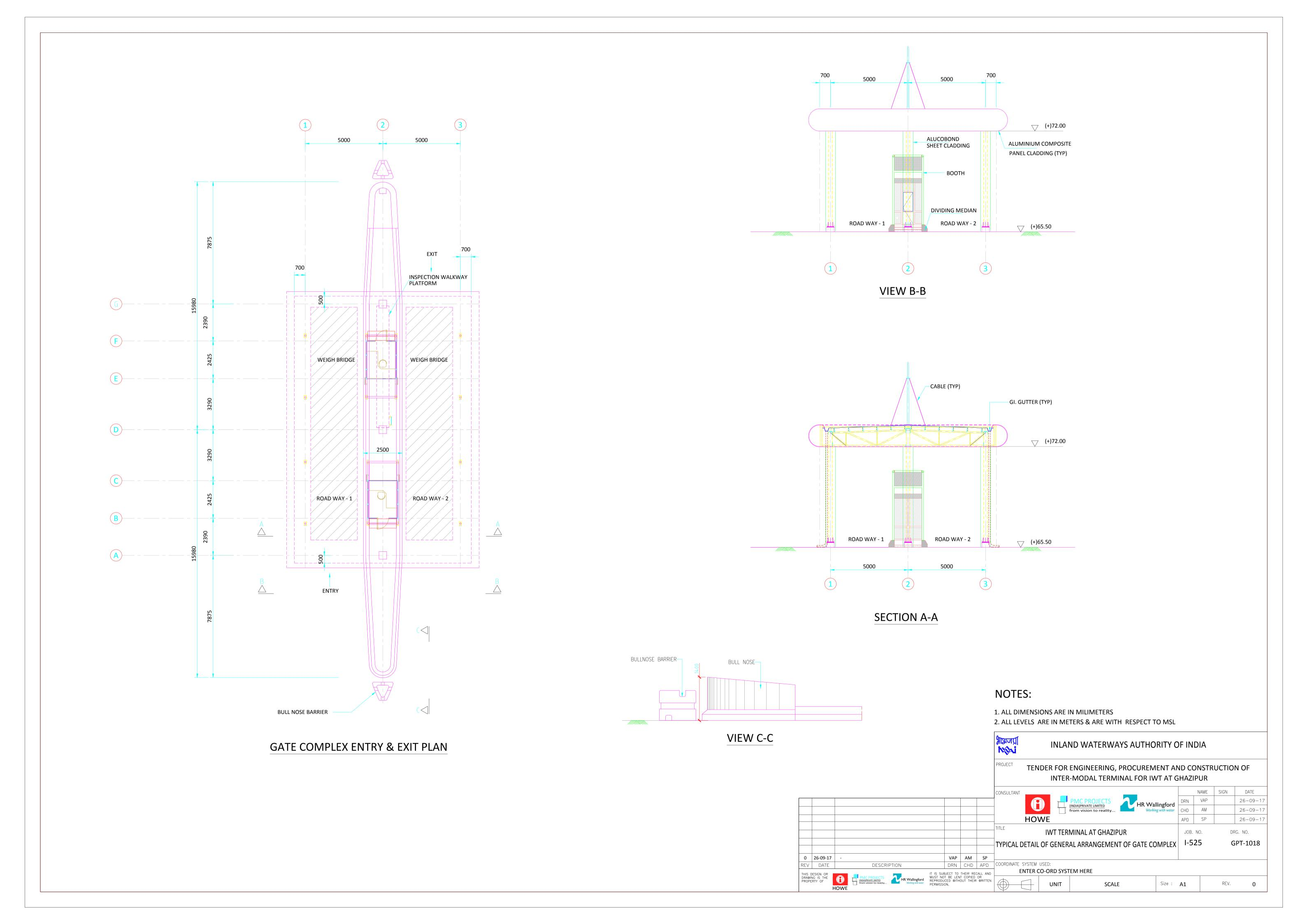


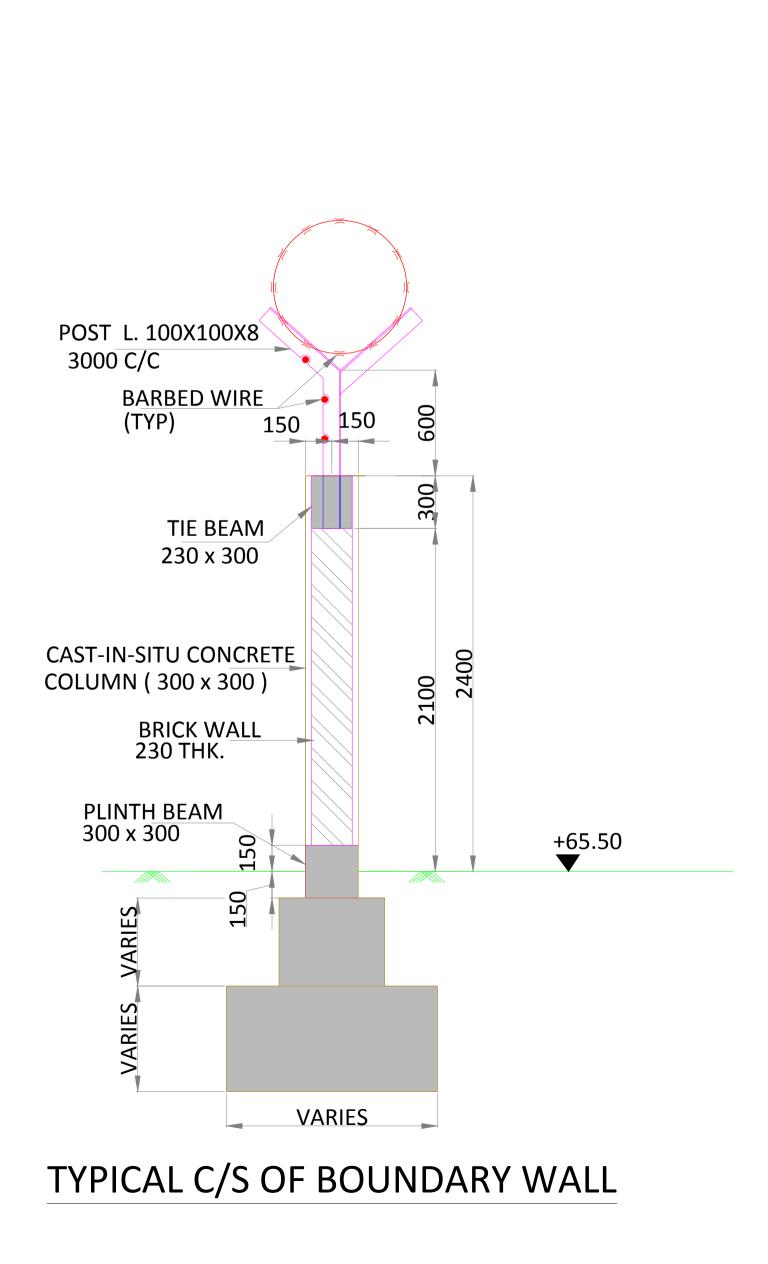












**BOUNDARY WALL** PROPOSED TERMINAL AREA **KEY PLAN** LEGEND: PROPOSED TERMINAL AREA NOTES: 1. ALL DIMENSIONS ARE IN MILIMETRE 2. ALL LEVELS ARE IN METRE & ARE WITH RESPECT TO MSL INLAND WATERWAYS AUTHORITY OF INDIA TENDER FOR ENGINEERING, PROCUREMENT AND CONSTRUCTION OF INTER-MODAL TERMINAL FOR IWT AT GHAZIPUR 26-09-17 26-09-17 HOWE 26-09-17 IWT TERMINAL AT GHAZIPUR -TYPICAL JOB. NO. DRG. NO. I-525 GPT-1019 DETAIL OF BOUNDARY WALL WITH FENCING 
 0
 26-09-17

 REV
 DATE
 DRN CHD APD COORDINATE SYSTEM USED:

ENTER CO-ORD SYSTEM HERE DESCRIPTION SCALE Size: A1 REV.

